### **Maranoa Balonne Region Plant Index**

Common name	Scientific name	Page
African boxthorn*	Lycium ferocissimum	MB12, MB14, MB15, MB16
African lovegrass*	Eragrostis curvula	MB06, MB07, MB10, MB12, MB15
Angleton grass*	Dichanthium aristatum cv. Floren	MB04, MB05, MB09, MB11
austral toadflax	Thesium australe	MB09
Bambatsi*	Panicum coloratum var. makarikariense	MB03, MB04, MB05, MB09, MB11, MB18
barbwire grass	Cymbopogon refractus	MB02, MB07, MB10, MB13, MB16
barrel medic*	Medicago truncatula	MB03, MB04, MB05, MB09, MB11, MB12, MB13, MB15, MB16, MB18
Bathurst burr*	Xanthium spinosum	MB03, MB04, MB05 MB09, MB18
bauhinia	Lysiphyllum sp.	MB03, MB09, MB11
beefwood	Grevillea striata	MB17
belah	Casuarina cristata	MB03, MB04, MB09, MB11, MB12, MB16, MB18
bendee	Acacia catenulata	MB01, MB08
Birdsville indigo	Indigofera linnaei	MB08, MB10, MB13, MB14, MB17
black box	Eucalyptus largiflorens	MB05
black speargrass	Heteropogon contortus	MB02, MB06, MB07, MB10, MB14
bladder ketmia	Hibiscus trionum	MB03
boonaree	Alectryon oleifolius	MB11, MB15
bottletree	Brachychiton rupestris	MB18
bottlewasher grasses	Enneapogon spp.	MB01, MB10, MB13, MB14, MB17
box grass	Paspalidium constrictum	MB08, MB12, MB11, MB14, MB16
brigalow	Acacia harpophylla	MB03, MB04, MB16, MB18
brigalow grass	Paspalidium carspitosum	MB03, MB04, MB16, MB18
brown bloodwood	Corymbia trachyphloia	MB02
buck spinifex	Triodia mitchellii	MB10, MB13, MB14



Common name	Scientific name	Page
budgeroo	Lysicarpus angustifolius	MB02, MB10
buffel grass*	Cenchrus ciliaris	MB03, MB04, MB05, MB06, MB06, MB07, MB11, MB12, MB13, MB14, MB15, MB16, MB17, MB18
bull Mitchell grass	Astrebla squarrosa	MB05
bulloak	Hakea chordophylla	MB06, MB07, MB10, MB11, MB13
burgundy bean	Macroptilium bracteatum cvv. Cadarga, Juanita	MB03, MB04, MB05, MB09, MB18
burr medic*	Medicago polymorpha	MB03, MB04, MB09, MB18
butter bush	Senna artemisioides subsp. coriacea	MB15
button grass	Dactyloctenium radulans	MB15
Caatinga stylo*	Stylosanthes seabrana	MB03, MB04, MB05, MB09, MB11, MB12, MB13, MB15, MB16, MB18
cane panic	Walwhalleya subxerophila	MB14
Chinchilla wattle	Acacia chinchillensis	MB10
climbing caustic	Euphorbia sarcostemmoides	MB08
comet grass	Perotis rara	MB02
coolibah	Eucalyptus coolabah	MB05, MB09
cotton panic	Digitaria brownii	MB12, MB14, MB16, MB17
creeping bluegrass*	Bothriochloa insculpta cvv. Bisset, Hatch	MB03, MB11, MB12, MB13, MB15, MB16, MB18
curled wiregrass	Aristida platychaeta	MB04, MB10, MB13, MB15 MB16
curly Mitchell grass	Astrebla lappacea	MB09, MB11
curly windmill grass	Enteropogon acicularis	MB01, MB06, MB07, MB08, MB11, MB12, MB15, MB16, MB17
currant bush	Carissa ovata	MB01, MB04, MB11, MB12, MB14, MB15, MB16
cypress pine	Callitris endlicheri (black), C. glaucophylla (white)	MB01, MB06, MB07, MB10, MB17
dark wiregrass	Aristida calycina	MB02, MB12, MB17, MB18
darling pea	Swainsona sp.	MB03, MB09
desert bluegrass	Bothriochloa ewartiana	MB10, MB11, MB12, MB14



Common name	Scientific name	Page
digit grass	Digitaria eriantha cv. Premier	MB06, MB07, MB12, MB13, MB15, MB16, MB17, MB18
desmanthus	Desmanthus virgatus	MB03, MB04, MB05, MB09, MB09, MB18
early spring grass	Eriochloa pseudoacrotricha	MB02, MB03, MB05, MB09, MB12, MB15, MB16
Ellangowan poison bush	Eremophila deserti	MB11, MB12, MB14, MB15
emu foot	Cullen tenax	MB09, MB12
fairy grass	Sporobolus caroli	MB04, MB05, MB15
false sandalwood	Eremophila mitchellii	MB04, MB07, MB11, MB14, MB15, MB16, MB17, MB18
feathertop wiregrass	Aristida latifolia	MB09
finger panic	Digitaria coencola	
fine stem stylo*	Stylosanthes hippocampoides formerly Stylosanthes guianensis var. intermedia	MB06, MB07
five-minute grass	Tripogon Ioliiformis	MB11, MB12, MB14, MB17
forest bluegrass	Bothriochloa bladhii	MB04 MB05 MB10, MB11, MB13
galvanised burr	Sclerolaena bicornis	MB03, MB06, MB09, MB14, MB15, MB16, MB18
Gatton panic*	Panicum maximum	MB03, MB11, MB16
gidgee	Acacia cambagei	MB05
gilgai darling pea	Swainsona campylantha	MB03, MB04, MB05
glycine pea	Glycine tabacina	MB02, MB04, MB06, MB07, MB10, MB11, MB12, MB14, MB16, MB18
golden beard grass	Chrysopogon fallax	MB05, MB10, MB12, MB13, MB14, MB15, MB17
granite lovegrass	Eragrostis alveiformis	MB12
green panic*	Panicum maximum var. trichoglume	MB18
grey rattlepod	Crotalaria dissitiflora	MB11, MB15
greybeard grass	Amphipogon caricinus	MB17
gum-topped ironbark	Eucalyptus decorticans	MB02
hairy panic	Panicum effusum	MB07, MB14
hooky grass	Ancistrachne uncinulata	MB01
hoop Mitchell grass	Astrebla elymoides	MB09, MB11



Common name	Scientific name	Page
Indian bluegrass*	Bothriochloa pertusa var. Medway	MB14
ironbark	Eucalyptus sp.	MB08
ironwood	Acacia excelsa	MB15, MB17
jericho wiregrass	Aristida jerichoensis	MB06, MB07, MB11, MB12, MB15, MB17
kangaroo grass	Themeda triandra	MB02, MB08, MB10, MB12, MB13, MB14, MB17
kerosene wiregrass	Aristida contorta	MB02, MB10, MB13
kurrajong	Brachychiton populneus	MB13
lancewood	Acacia shirleyi	MB01, MB08
leopardwood	Flindersia maculosa	MB16
lignum	Muehlenbeckia cunninghamii	MB05
limebush	Citrus glauca	MB04
lippia*	Phyla canescens	MB05, MB11
lovegrasses	Eragrostis spp.	MB18
lucerne*	Medicago sativa	MB03, MB04, MB05, MB09, MB18
leucaena*	Leucaena leucocephala	MB03, MB04, MB05, MB09, MB18
many-headed wiregrass	Aristida caput-medusae	MB01, MB06, MB07, MB10, MB13
Maranoa wattle (or womal)	Acacia maranoensis	MB04
Miles mulga	Acacia aprepta	MB01
mimosa*	Acacia farnesiana	MB09
mintweed*	Salvia reflexa	MB03, MB09, MB16, MB18
mother-of-millions*	Bryophyllum delagoense	MB07, MB11, MB12, MB13, MB15, MB16
mountain coolibah	Eucalyptus orgadophila	MB13, MB18
mountain wanderrie grass	Eriachne mucronata	MB06, MB08, MB14, MB17
mulga	Acacia aneura	MB08, MB14, MB17
mulga fern	Cheilanthes tenuifolia	MB06, MB07, MB08, MB14, MB15
mulga Mitchell grass	Thyridolepis mitchelliana	MB01, MB08, MB14, MB17



Common name	Scientific name	Page
mulga oats	Monachather paradoxus	MB08, MB14, MB17
myall	Acacia pendula	MB05, MB09
narrow-leaved ironbark	Eucalyptus crebra	MB01, MB06, MB07, MB10, MB13
native couch	Brachyachne convergens	MB09
native indigo	Indigofera linifolia	MB06, MB07, MB08, MB10, MB13 MB14, MB17
native millet	Panicum decompositum	MB05, MB09, MB12
native oatgrass	Themeda avenacea	MB10, MB13
native sensitive plant	Neptunia gracilis forma gracilis	MB11, MB12
neverfail	Eragrostis setifolia	MB05, MB15
Noogoora burr*	Xanthium occidentale	MB03, MB04, MB05, MB09, MB11, MB18
ooline	Cadellia pentastylus	MB16
parkinsonia*	Parkinsonia aculeata	MB05
parthenium*	Parthenium hysterophorus	MB03, MB04, MB05, MB09, MB18
pigweed	Portulaca oleracea	MB03, MB07, MB09, MB14, MB15, MB16, MB18
pimelea	Pimelea sp.	MB06, MB07, MB08, MB14, MB15, MB16
pitted bluegrass	Bothriochloa decipiens	MB01, MB02, MB06, MB07, MB08, MB10, MB11, MB12, MB13, MB14, MB15, MB16
poplar box	Eucalyptus populnea	MB01, MB03, MB05, MB07, MB09, MB11, MB12, MB13, MB14, MB15, MB16, MB17
poverty grass	Eremochloa bimaculata	MB01, MB06, MB10, MB13
prickly pear*	Opuntia stricta	MB03, MB04, MB16
purple lovegrass	Eragrostis lacunaria	MB01, MB07, MB11, MB17
purple pigeon grass*	Setaria incrassata cv. Inverell	MB04, MB05, MB18
purple wiregrass	Aristida ramosa	MB06, MB07, MB10, MB11, MB12, MB13, MB15, MB16
Queensland bluegrass	Dichanthium sericeum	MB03, MB04 MB05, MB09, MB11, MB12, MB13, MB14, MB16, MB18
quinine	Petalostigma pubescens	MB10



Common name	Scientific name	Page
rare panic	Paspalidium rarum	MB01
rat's tail couch	Sporobolus mitchellii	MB03, MB04, MB05, MB18
red Flinders grass	Iseilema vaginiflorum	MB05
red Natal grass*	Melinis repens	MB06
Rhodes grass*	Chloris gayana	MB06, MB07, MB11, MB12, MB13, MB16, MB14, MB15, MB18
rhynchosia	Rhynchosia minima	MB02, MB09
river red gum	Eucalyptus camaldulensis	MB05
rough speargrass	Austrostipa scabra	MB01, MB08, MB14, MB15, MB14, MB17
rusty gum	Angophora leiocarpa	MB01, MB02, MB10
scrub leopardwood	Flindersia dissosperma	MB04
serradella*	Ornithopus compressus cvv. Santorini, Madeira; O. pinnatus cv. Jebala; O. sativus cvv. Cadiz, Erica	MB06, MB07
sesbania pea	Sesbania cannabina	MB05
silky browntop	Eulalia aurea	MB09, MB14
silky umbrella grass	Digitaria ammophila	MB07, MB14, MB17
silkyheads	Cymbopogon obtectus	MB02, MB17
silver-leaved ironbark	Eucalyptus melanophloia	MB01, MB06, MB07, MB10, MB13, MB14, MB15
slender chloris	Chloris divaricata	MB03, MB04, MB12, MB18
slender tick trefoil	Desmodium varians	MB08, MB10, MB12, MB14, MB17
small Flinders grass	Iseilema membranaceum	MB09
small mulga Mitchell grass	Thyridolepis xerophila	MB01
snail medic	Medicago scutellata cvv. Sava, Kelson	MB03, MB04, MB05, MB09, MB18
spinifex	Triodia sp.	MB14
spurred vetch	Vicia monantha	MB09
tall chloris	Chloris ventricosa	MB11, MB16
tall finger grass*	Digitaria milanjiana cv. Strickland	MB06, MB07, MB13, MB15, MB16, MB18
three-awn wanderrie grass	Eriachne aristidea	MB17



Common name	Scientific name	Page
Toreador medic*	Medicago tornata x littoralis hybrid	MB11, MB12, MB13, MB15, MB16
tumbledown gum	Eucalyptus dealbata	MB06
twirly windmill grass	Enteropogon ramosus	MB03, MB04
umbrella canegrass	Leptochloa digitata	MB05
umbrella grass	Digitaria divaricatissima	MB01
Wardell's wattle	Acacia wardellii	MB01
Warrego summer grass	Paspalidium jubiflorum	MB03, MB04
weeping lovegrass	Eragrostis parvifolia	MB05
weir vine	Ipomoea calobra	MB06, MB08, MB14
western white gum	Eucalyptus argophloia	MB04
white cypress pine	Callitris glaucophylla	MB13
white speargrass	Aristida leptopoda	MB03, MB04, MB09, MB15
whitewood	Atalaya hemiglauca	MB09
wilga	Geijera parviflora	MB11, MB12, MB18
wiregrasses	Aristida spp.	MB08
woolly glycine	Glycine tomentella	MB01, MB18
woollybutt	Eucalyptus chartaboma	MB17
Wynn cassia	Chamaecrista rotundifolia var. rotundifolia cv. Wynn	MB06, MB07
yabila grass	Panicum queenslandicum	MB09

Eucalyptus ochrophloia

yapunyah



MB05

<sup>\*</sup> Denotes non-native species

## Bendee ridges



Landform

Undulating country and low scarps. Slopes 1.5-6%.

**Woody vegetation** 

Bendee or lancewood or Miles mulga (near Yuleba and Glenmorgan), poplar box, silver-leaved ironbark, narrow-leaved ironbark, rusty gum, cypress pine, currant bush.

Expected pasture composition

\* Denotes non-native "Expected Pasture Composition" species.

Preferred

Hooky grass, umbrella grass, mulga Mitchell grass, small mulga Mitchell grass.

Intermediate

Pitted bluegrass, bottlewasher grasses, curly windmill grass.

Non-preferred

Many-headed wiregrass, poverty grass, purple lovegrass, rough speargrass.

Legumes

Woolly glycine.

Annual grasses

Rare panic.

Suitable sown pastures

Not suitable for sown pastures.

Introduced weeds

Soils

Colour varies from reddish brown to light grey-brown to yellowish brown. All are skeletal soils and shallow massive earths.

Description

**Surface:** Firm to hard-setting; **Surface texture:** Fine sandy clay loam; **Subsoil texture:** weathered sandstone.

Water availability

Very low.

Rooting depth

Very shallow.

**Fertility** 

Low to moderate total nitrogen; very low phosphorus.



Salinity

Non-saline

Sodicity

Non-sodic

рΗ

Acid pH throughout profile.

## Long-term carrying capacity information (A condition)

Based on fully watered area for 1AE = 450 kg animal consuming 8kg DM/day					
Median annual ra	Median annual rainfall 546 – 561 mm				
Pasture type	Median tree cover	Median annual pasture growth	Safe annual utilisation pasture growth	LTCC	
	(TBA m²/ha) (FPC %)	(DM kg/ha)	(%)	(ha/AE)	
Native species	0 TBA/FPC	1890 - 1910	15%	10	
	8 TBA 20 FPC	650 - 690	15%	28 – 30	

### **Enterprise**

Breeding and some growing.

## Land use and management recommendations

- Limited to timber production and sparse grazing of poorly productive native pastures.
- Suitable for bee-keeping if suitable tree species are present e.g. ironbarks.

#### Land use limitations

- Regrowth difficult to control.
- Very shallow and stony soils.
- Plant available water capacity is very low.
- Fertility levels very low to medium.

### Conservation features and related management

- Bendee scrubs and woodlands, especially those deeper soils, have been preferentially cleared and subject to structural alteration.
- These areas provide habitat for rare and threatened species fauna (the little pied bat, brigalow scaly-foot) and flora (Wardell's wattle); and a wide range of mammals (e.g. wallaroo), birds (e.g. grey-crowned babbler, thornbills, pardalotes, honeyeaters), and reptiles (e.g. spiny knob-tailed gecko and striped skinks).
- These areas can be heavily impacted by goats, which decimate the ground layer.
- Maintenance of vegetative cover is important in minimising excessive runoff and erosion of associated lands.
- Control of feral animals can help prevent degradation of the ground layer.

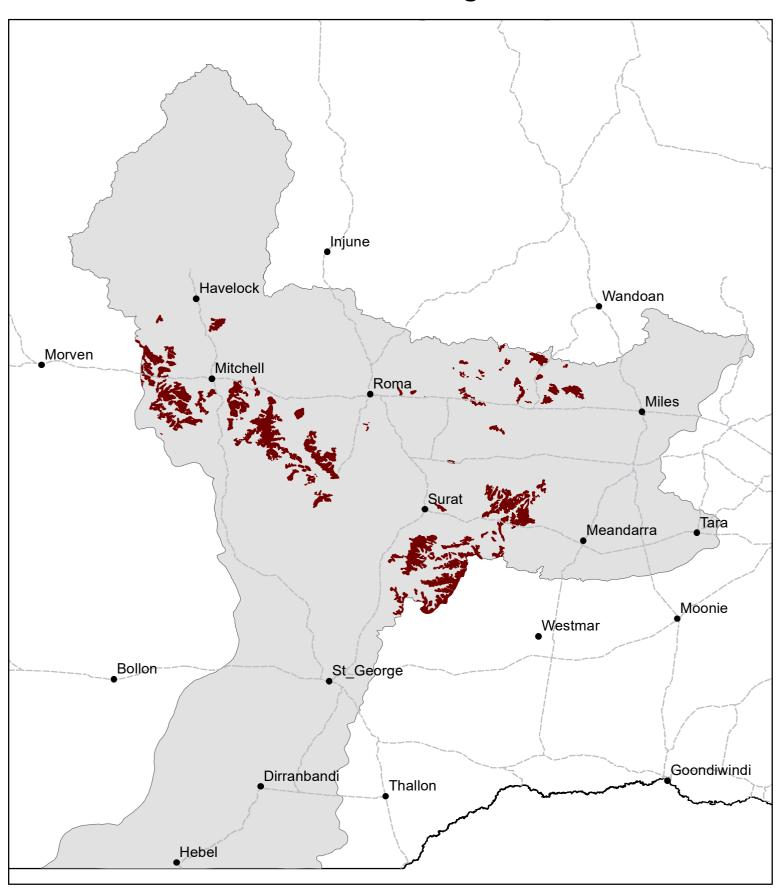
### **Regional Ecosystems**

11.7.1, 11.7.2, 11.7.5, 11.7.5b, 11.10.3.

Land units; map units; land resource areas, soil associations Land Units (Galloway et al 1974) 22; Map Units (DPI 1984) 5,15d, 35, 41; LRA, Soil Associations (DPI 1996) Light Forests, Minnabilla 9a/9b/9c; LRA (DPI 1987) 11 Straun.



### **MB01 Bendee ridges**



Area of land type in region: 4%

Median rainfall (region): 400 – 615 mm Average rainfall (region): 438 – 630 mm

Area of land type with FPC: 41%

Median FPC: 20% Median TBA: 8 m2/ha



Bloodwood-ironbark woodland on steep rocky hills



Landform

Sandstone hills and ranges.

**Woody vegetation** 

Gum topped ironbark, brown bloodwood, rusty gum, budgeroo.

Expected pasture composition

\* Denotes non-native "Expected Pasture Composition" species.

Preferred

Black speargrass, kangaroo grass.

Intermediate

Pitted bluegrass, silkyheads, barbwire grass, early spring grass.

Non-preferred

Wiregrasses (e.g. dark).

Legumes

Rattlepods, glycine pea.

Annual grasses

Comet grass. Kerosene (non-preferred).

Suitable sown pastures

Not suitable for sown pastures.

Introduced weeds

Soils

Predominately shallow (<35 cm), stony or gravelly texture contrast and sandy soils.

Description

**Surface:** Hard-setting or occasionally loose; **Surface texture:** clay loam or loamy sand; **Subsoil texture:** light clay or loamy sand or decomposing rock.

Water availability

Very low

Rooting depth

Generally shallow (<35 cm)



**Fertility** 

Low to moderate total nitrogen; low to moderate phosphorus.

Salinity

Low to high (depending on landscape position)

Sodicity

Non-sodic

pН

Strongly alkaline

## Long-term carrying capacity information (A condition)

Based on fully watered area for 1AE = 450 kg animal consuming 8kg DM/day				
Median annual rainfall 552 – 615 mm				
Pasture type	Median tree cover	Median annual pasture growth	Safe annual utilisation pasture growth	LTCC
	(TBA m²/ha) (FPC %)	(DM kg/ha)	(%)	(ha/AE)
Native species	0 TBA/FPC	2300 - 2580	20%	5.7 – 6.4
	7 TBA 18 FPC	1100 - 1420	20%	10 – 13

### **Enterprise**

#### Breeding

## Land use and management recommendations

- Not suitable for development.
- Stock conservatively to maintain 3P grasses.

### Land use limitations

- Hard-setting surface affects infiltration.
- · Low fertility.

### Conservation features and related management

- This land type provides habitat for rare and threatened fauna (glossy-black cockatoo, collared delma, brigalow scaly-foot, golden-tailed gecko) and flora (a number of wattles and eucalypts, *Bertya calycina, Calytrix islensis*).
- Many areas have been extensively logged which has meant the removal of many 'habitat' trees.
- The large, old, hollow-bearing trees are very important for koalas and possums and gliders (e.g. yellow-bellied, squirrel and sugar gliders), large parrots, cockatoos and owls to use for nesting.
- The system has a high diversity of birds, including honeyeaters, thornbills and pardalotes.

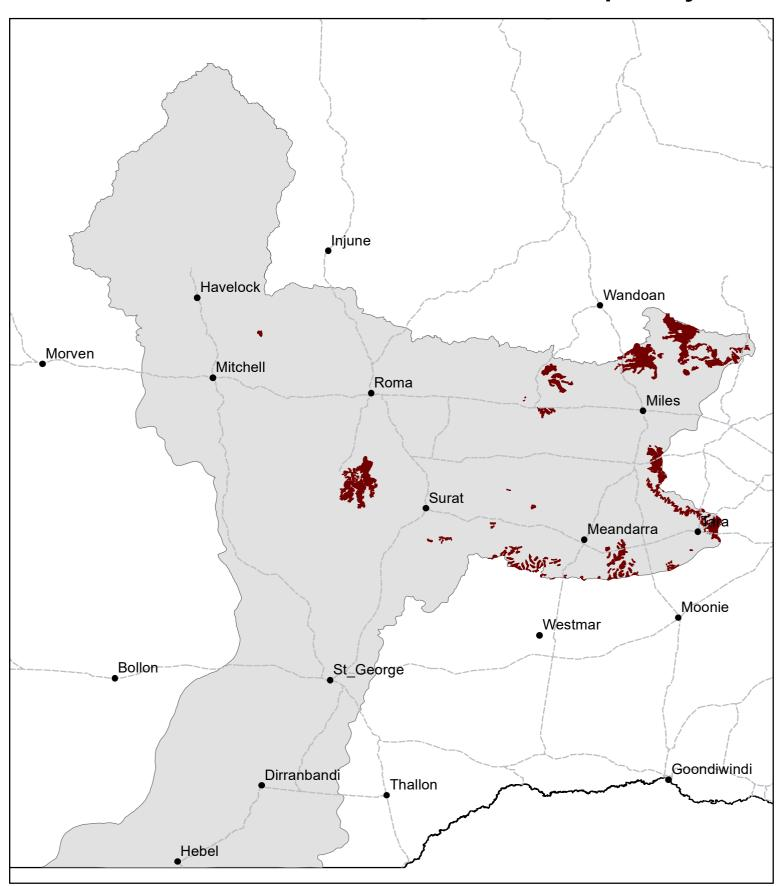
### **Regional Ecosystems**

11.5.21, 11.7.4.

Land units; Map units; Land resource areas, Soil associations Land Units (Galloway et al 1974) 1; LRA, Soil Associations (DPI 1996) Light Forests, 9a/9b/9c; Land Resource Areas (DPI 1987) 12 Merivale, 10 Macwood (minor).



### MB02 Bloodwood-ironbark woodland on steep rocky hills



Area of land type in region: 2%

Median rainfall (region): 400 – 615 mm Average rainfall (region): 438 – 630 mm

Area of land type with FPC: 59%

Median FPC: 18% Median TBA: 7 m2/ha



### Brigalow belah scrub



Landform

Undulating plains (1-3%) and short footslopes to 8% associated with low hills and

**Woody vegetation** 

**Expected pasture** composition Brigalow open forest and brigalow in association with belah, poplar box or bauhinia.

\* Denotes non-native "Expected Pasture Composition" species.

Preferred

Queensland bluegrass, buffel grass\*.

Intermediate

Slender chloris, early spring grass, twirly windmill grass, brigalow grass, Warrego summer grass.

Non-preferred

White speargrass, rat's tail couch.

Legumes

Rhynchosia, gilgai darling pea.

Suitable sown pastures

Buffel grass, Bambatsi, creeping bluegrass, Gatton panic, desmanthus, medic (barrel, burr), Caatinga stylo, leucaena. Short term (2 to 5 years) lucerne, burgundy bean, snail medic.

Introduced weeds

Bladder ketmia, parthenium, Noogoora burr, Bathurst burr, prickly pear.

Soils

Brown or grey cracking clay (brown vertosol).

Description

Surface: Finely structured self-mulching; Surface texture: medium clay; Subsoil texture: heavy clay.

Water availability

Low

Rooting depth

Moderate

**Fertility** 

Low to moderate total nitrogen; low to moderate phosphorus.

Salinity

Medium to very highly saline.

Sodicity

Subsoils are sodic to strongly sodic.



рH

Surface mildly alkaline; subsoils strongly alkaline; deep subsoils strongly acid.

# Long-term carrying capacity information (A condition)

Based on fully watered area for 1AE = 450 kg animal consuming 8kg DM/day				
Median annual ra	infall 546 – 615 mi	m		
Pasture type	Median tree cover	Median annual pasture growth	Safe annual utilisation pasture growth	LTCC
	(TBA m²/ha) (FPC %)	(DM kg/ha)	(%)	(ha/AE)
Native species	0 TBA/FPC	3290 - 4060	30%	2.4 - 3.0
	9 TBA 22 FPC	1470 - 2090	30%	4.7 – 6.6
Buffel		3940 - 4860	35%	1.7 – 2.1

### **Enterprise**

#### Finishing

## Land use and management recommendations

- Most areas of brigalow belah scrub have been cleared and established to improved pastures.
- Retain trees on beds and banks of watercourses to minimise erosion.
- Maintain vegetation belts for wildlife habitats and corridors.
- Suitable for long-term cropping grain and fodder crops.

#### Land use limitations

- Regrowth of some species.
- Surface sealing soils.
- Lower subsoils are strongly sodic and very dispersible with medium to very high levels of salinity – these conditions reduce the actual rooting depth and hence the available water and nutrients.
- Dense stands of burrs (galvanised) and broad-leaved plants (mintweed, pigweed, darling pea) may limit pasture growth, productivity and be toxic to stock.

### Conservation features and related management

- Brigalow, particularly in association with belah, provides potential habitat for a
  wide range of rare and threatened fauna. These include birds (e.g. glossy blackcockatoo, painted honeyeater, black-chinned honeyeater); mammals (greater
  long-eared bat, little pied bat); reptiles (woma python, golden-tailed gecko,
  brigalow scaly-foot); frogs; and even some insects (imperial hairstreak butterfly).
- These areas have a very high bird diversity (e.g. yellow-tailed black-cockatoo, blue bonnet, red-winged parrot, many honeyeaters, thornbills, speckled warbler, spotted bowerbird), and a high diversity of reptiles (e.g. velvet geckos, slider skinks (*Lerista* spp.), striped skinks (*Ctenotus* spp.).
- Some areas are prone to scalding and many areas have been, extensively cleared for cropping and pasture. Use of a combination of soil conservation techniques will help minimise soil erosion and scalding.
- Introduced pasture grasses (e.g. buffel or green panic) may invade native pastures, increase fuel loads in the ground layer and make them sensitive to fire damage.
- Control of feral animals such as pigs and foxes can help to protect native wildlife in this habitat.

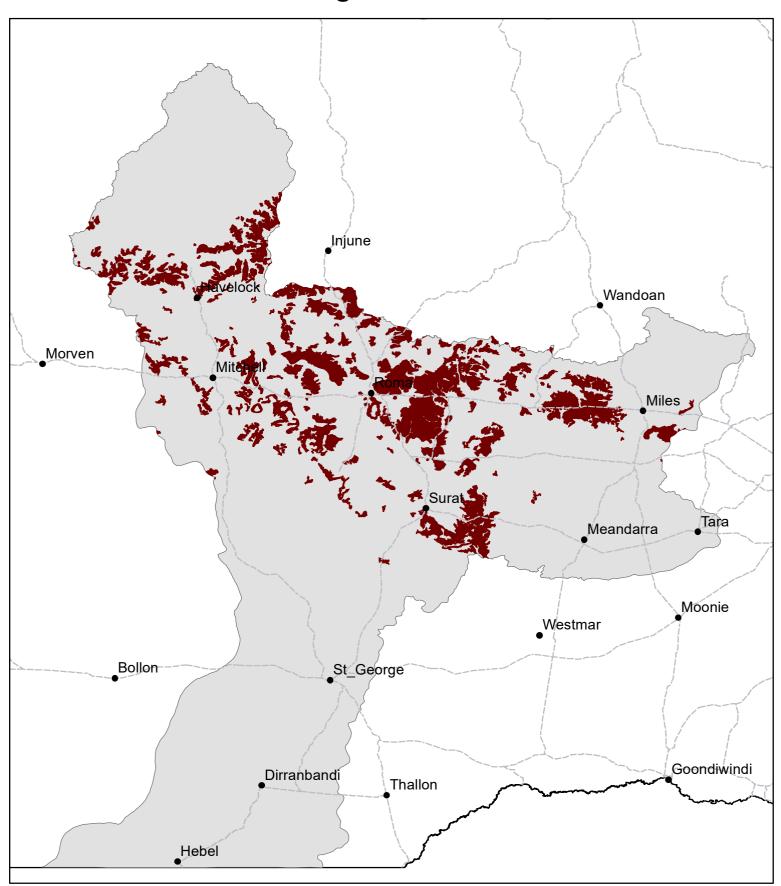
#### **Regional Ecosystems**

11.3.1, 11.4.3, 11.7.1, 11.9.5, 11.9.5a.

Land units; Map units; land resource areas, Soil associations Land Units (Galloway *et al* 1974) 40, 41, 43, 53; Map Units (DPI 1984) 5, 6, 7, 9 (123, 124, 131); LRA, Soil Associations (DPI 1996) Brigalow Rises, Ulimaroa 5a/5b/5c; LRA (DPI 1987) 2 - Brigalow Uplands.



### MB03 Brigalow belah scrub



Area of land type in region: 11%

Median rainfall (region): 400 – 615 mm

Average rainfall (region): 438 – 630 mm

Area of land type with FPC: 17%

Median FPC: 22% Median TBA: 9 m2/ha



### **Brigalow with melonholes**



Landform

Undulating scrub plains.

Woody vegetation

Brigalow belah open forest, false sandalwood, currant bush.

Expected pasture composition

\* Denotes non-native "Expected Pasture Composition" species.

Preferred

Forest bluegrass, Queensland bluegrass, buffel grass\*.

Intermediate

Slender chloris, twirly windmill grass, brigalow grass, Warrego summer grass.

Non-preferred

White speargrass, curled wiregrass, rat's tail couch, fairy grass.

Legumes

Glycine pea, gilgai darling pea.

Suitable sown pastures

Buffel grass, Bambatsi, purple pigeon, Angleton grass, desmanthus, medic (barrel, burr), Caatinga stylo. Leucaena where soils >120 cm. Short term (2 to 5 years) lucerne, burgundy bean, snail medic.

Introduced weeds

Parthenium, Noogoora burr, Bathurst burr, prickly pear.

Soils

Gilgaied, deep, grey or brown cracking clays (brown or grey vertosol).

Description

**Surface:** Variations between self-mulching to hard-setting (depends on depressions and mounds); **Surface texture:** medium to heavy clay; **Subsoil texture:** medium to heavy clay.

Water availability

Low to moderate (usually lower on mounds).

Rooting depth

Shallow

Fertility

Low to moderate total nitrogen; low to moderate phosphorus.

Salinity

Deep subsoils are highly (depressions) to very highly (mounds) saline.

Sodicity

Subsoils are sodic to strongly sodic.



рΗ

Neutral to alkaline at surface, becoming strongly alkaline with depth, and then grades to strongly acid in deep subsoil.

## Long-term carrying capacity information (A condition)

Based on fully watered area for 1AE = 450 kg animal consuming 8kg DM/day				
Median annual ra	Median annual rainfall 450 – 615 mm			
Pasture type	Median tree cover	Median annual pasture growth	Safe annual utilisation pasture growth	LTCC
	(TBA m²/ha) (FPC %)	(DM kg/ha)	(%)	(ha/AE)
Native species	0 TBA/FPC	1860 - 2730	30%	3.6 – 5.2
	8 TBA 20 FPC	910 - 1480	30%	6.6 – 11

### **Enterprise**

#### Finishing

## Land use and management recommendations

Land use limitations

### Land use in heavily gilgaied areas is predominantly grazing of cattle on improved pastures.

- Suitable for continuous grain and fodder cropping where melonholes are not severe.
- Melonholes and poor surface structure.
- Regrowth, particularly limebush, can limit productivity.
- Subsoil sodicity.
- Effective soil depth levelling will expose strongly sodic and highly saline subsoils which will increase plant growth problems.
- Difficult to blade plough effectively.
- Dense stands of burrs (galvanised) and broad-leaved plants (pigweed) may limit pasture growth, productivity and be toxic to stock.

### Conservation features and related management

- The brigalow areas provide potential habitat for rare and threatened flora species (e.g. western white gum, Maranoa wattle or womal), Eleocharis blakeana, Solanum stenopterum, Xerothamnella herbacea); birds (e.g. glossy black-cockatoo, painted honeyeater, black-chinned honeyeater); mammals (greater long-eared bat, little pied bat); reptiles (golden-tailed gecko, brigalow scaly-foot); frogs (rough frog); and insects (imperial hairstreak butterfly).
- Melonhole or gilgai areas are extremely important wetland habitat as many species prefer breeding in temporary, rather than permanent, water sources. These areas provide breeding habitat for many frogs (e.g. burrowing frogs such as waterholding, rough, and New Holland; salmon-striped, marsh, barking and holy-cross). They are also important for aquatic insects adapted to temporary waterholes (e.g. shield shrimps).
- This land type has been extensively cleared for cropping and pasture and often exists primarily as regrowth, isolated paddock trees, or small clumps of brigalow/belah.
- Use of a combination of soil conservation techniques will help minimise soil erosion and scalding.
- Natural regeneration should be encouraged to develop connectivity with other areas of remnant vegetation; provide shelter for stock/crops; enhance grass growth and productivity.
- Control of feral animals such as pigs and foxes can help to protect native wildlife in this habitat.

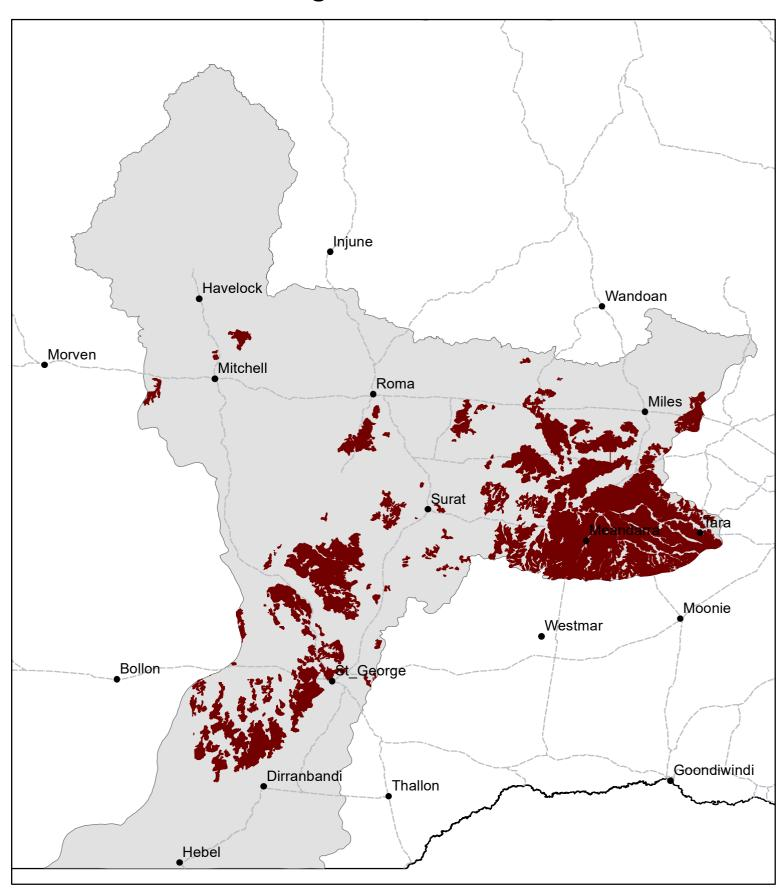
### **Regional Ecosystems**

6.4.1, 6.4.2, 11.4.3a.

Land units; Map units; land resource areas, Soil associations Land Units (Galloway *et al* 1974) 44, 58; Map Units (DPI 1984) 6 (124); LRA, Soil Associations (DPI 1996) Brigalow Plains, Tara 4a/4b; LRA (DPI 1987) 5 - Tartulla (minor area).



### **MB04** Brigalow with melonholes



Area of land type in region: 15% Median rainfall (region): 400 – 615 mm Average rainfall (region): 438 – 630 mm

Area of land type with FPC: 15%

Median FPC: 20% Median TBA: 8 m2/ha



### **Coolibah floodplains**



Landform

Flat plains (0-1%).

**Woody vegetation** 

Expected pasture composition

Coolibah, river red gum, black box, myall, poplar box, yapunyah, lignum and gidgee.

\* Denotes non-native "Expected Pasture Composition" species.

**Preferred** 

Forest bluegrass, Queensland bluegrass, buffel grass\*.

Intermediate

Mitchell grass (bull), golden beard grass, early spring grass, neverfail, native millet.

Non-preferred

Weeping lovegrass, umbrella canegrass, rat's tail couch, fairy grass.

Legumes

Sesbania pea, gilgai darling pea.

Annual grasses

Red Flinders grass.

Suitable sown pastures

Bambatsi, Angleton grass, purple pigeon grass, desmanthus, medic (barrel) Caatinga stylo. Leucaena where not frequently or severely flooded. Short term (2 to 5 years) lucerne, burgundy bean, snail medic.

**Introduced weeds** 

Bathurst burr, Noogoora burr, lippia, parkinsonia, parthenium.

Soils

Soils are deep cracking clays (black or brown vertosol).

Description

**Surface:** Fine self-mulching; **Surface texture:** medium heavy clay; **Subsoil texture:** heavy clay.

Water availability

Low

Rooting depth

Moderate

Fertility

Low total nitrogen; high phosphorus.

Salinity

Deep subsoils are highly to very highly saline.



### Sodicity

Subsoils are sodic to strongly sodic.

pΗ

Strongly alkaline.

### Long-term carrying capacity information (A condition)

Based on fully watered area for 1AE = 450 kg animal consuming 8kg DM/day				
Median annual rainfall 400 – 615 mm				
Pasture type	Median tree cover	Median annual pasture growth	Safe annual utilisation pasture growth	LTCC
	(TBA m²/ha) (FPC %)	(DM kg/ha)	(%)	(ha/AE)
Native species	0 TBA/FPC	1180 - 2330	30%	4.2 – 8.3
	7 TBA 18 FPC	550 - 1360	30%	7.2 – 18

### **Enterprise**

Growing and Finishing.

## Land use and management recommendations

- Mainly grazing of sheep and cattle on native pastures.
- Suitable for pasture improvement.

### Land use limitations

- Establishment problems with improved pastures due to crusting / cracking or coarse self-mulching surface.
- Restricted access in wet conditions.
- Flooding is a moderate hazard.
- Potential for weed invasion from upstream sources following flooding.
- Overgrazing native pastures may lead to an invasion of lippia.
- Dense stands of burrs (galvanised) and broad-leaved plants (pigweed) may limit pasture growth, productivity and be toxic to stock.

### Conservation features and related management

- These grassy woodlands provide habitat for rare and threatened species (e.g. squatter pigeon, black-chinned honeyeater, little pied bat, and powerful owl).
- Coolibah flood plains are very important for a whole suite of woodland-dependant birds (e.g. finches, fairy wrens, brown treecreeper and speckled warbler).
- Mature trees provide hollows for nesting birds, possums and gliders, and some hollow-dwelling reptiles like the freckled monitor (a small goanna) and the paleheaded snake.
- The tussock grasses provide habitat and refuge for mammals such as bandicoots, swamp wallabies and rufous bettongs.
- These areas have incurred extensive modification to the tree canopy structure, including the removal of large hollow-bearing trees, and to the ground layer and cover of tussock grasses.
- Coolibah floodplains are adapted to periodic flooding events, and hydrological changes (e.g. damming upstream, levee banks) can threaten the long term health of this system, and impact on episodic regeneration events. Parkinsonia and parthenium have invaded some areas.
- Maintenance of ground cover is important to minimise risk of sheet and gully erosion, reduce runoff, improve water quality and protect the wildlife habitat.
- Vigilance in controlling weed and feral animals can help prevent the degradation of these areas.

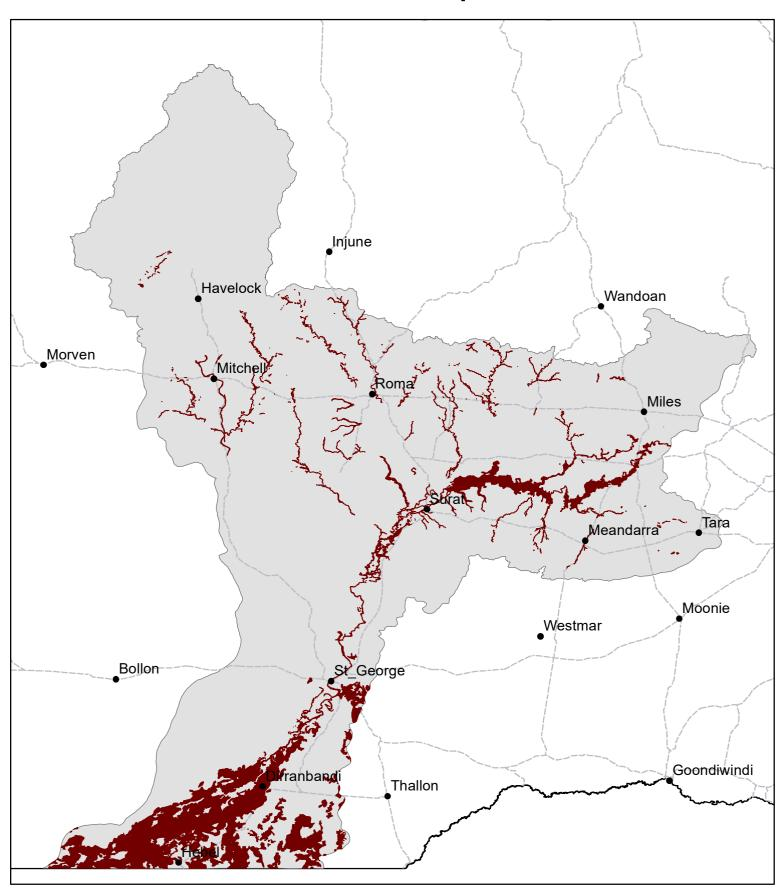
### **Regional Ecosystems**

6.3.3, 6.3.25, 11.3.3, 11.3.37, 11.3.4, 11.3.15, 11.3.15a, 11.3.16, 11.3.25, 11.3.27i, 11.3.28.

Land units; Map units; land resource areas, Soil associations Land Units (Galloway et al 1974) 71; Map Units (DPI 1984) 32a, 32b; LRA, Soil Associations (DPI 1996) Clay Alluvial Plains, Condamine1b; LRA (DPI 1987) 6 - Balonne.



### **MB05** Coolibah floodplains



Area of land type in region: 7%

Median rainfall (region): 400 – 615 mm Average rainfall (region): 438 – 630 mm

Area of land type with FPC: 36%

Median FPC: 18% Median TBA: 7 m2/ha



### Cypress pine on deep sands



Landform

Rolling to undulating.

**Woody vegetation** 

Cypress pine, tumbledown gum, silver-leaved and/or narrow-leaved ironbark, bulloak.

Expected pasture composition

\* Denotes non-native "Expected Pasture Composition" species.

Preferred

Black speargrass, buffel grass\*.

Intermediate

Curly windmill grass, pitted bluegrass.

Non-preferred

Wiregrasses (many-headed, Jericho, purple), poverty grass, mountain wanderrie grass, red Natal grass\*.

Legumes

Glycine pea, native indigo

Suitable sown pastures

Rhodes grass, digit grass, tall finger grass, buffel grass, serradella, Wynn cassia, fine stem stylo.

**Introduced weeds** 

African lovegrass.

Soils

Deep, reddish brown to yellowish brown sands (siliceous sand).

Description

Surface: Weak, soft sandy loam; Surface texture: sandy loam; Subsoil texture: sand.

Water availability

Low



Rooting depth

Deep

**Fertility** 

Very low total nitrogen; low phosphorus.

Salinity

Non-saline

pН

Medium acid throughout profile.

# Long-term carrying capacity information (A condition)

Based on fully watered area for 1AE = 450 kg animal consuming 8kg DM/day				
Median annual rainfall 400 – 561 mm				
Pasture type	Median tree cover	Median annual pasture growth	Safe annual utilisation pasture growth	LTCC
	(TBA m²/ha) (FPC %)	(DM kg/ha)	(%)	(ha/AE)
Native species	0 TBA/FPC	1320 - 1690	20%	8.7 - 11
	6 TBA 15 FPC	830 - 1110	20%	13 – 18
Sown			25%	

### **Enterprise**

### Breeding

## Land use and management recommendations

- Major use is state forest and apiculture.
- There are some low intensity grazing leases on native pastures in state forests.
- Not suitable for farming.
- Maintain surface cover to minimise erosion.

#### Land use limitations

- · Low fertility.
- Low plant available water capacity (due to excessive drainage).
- Dense stands of burrs (galvanised) and broad-leaved plants (mulga fern, pimelea, weir vine) may limit pasture growth, productivity and be toxic to stock.

### Conservation features and related management

- Habitat for rare and threatened fauna including the pink cockatoo, woma python, golden-tailed gecko and little pied bat.
- Many species are found in these areas including birds (e.g. red-tailed black cockatoo, babblers, treecreepers, lorikeets, white-winged triller, speckled warbler); and reptiles (ground-dwelling and tree-living geckoes, litter skinks, burrowing skinks, small nocturnal red-naped and Dwyer's snakes).
- Timber harvesting, by removing the oldest and largest trees, can alter the structure and habitat of these woodlands.
- The distribution and abundance of cypress pine may reflect fire history as regular burning prevents the regeneration of this species.
- Use of fire could assist in controlling woody weeds and enhance productivity of the land zone.

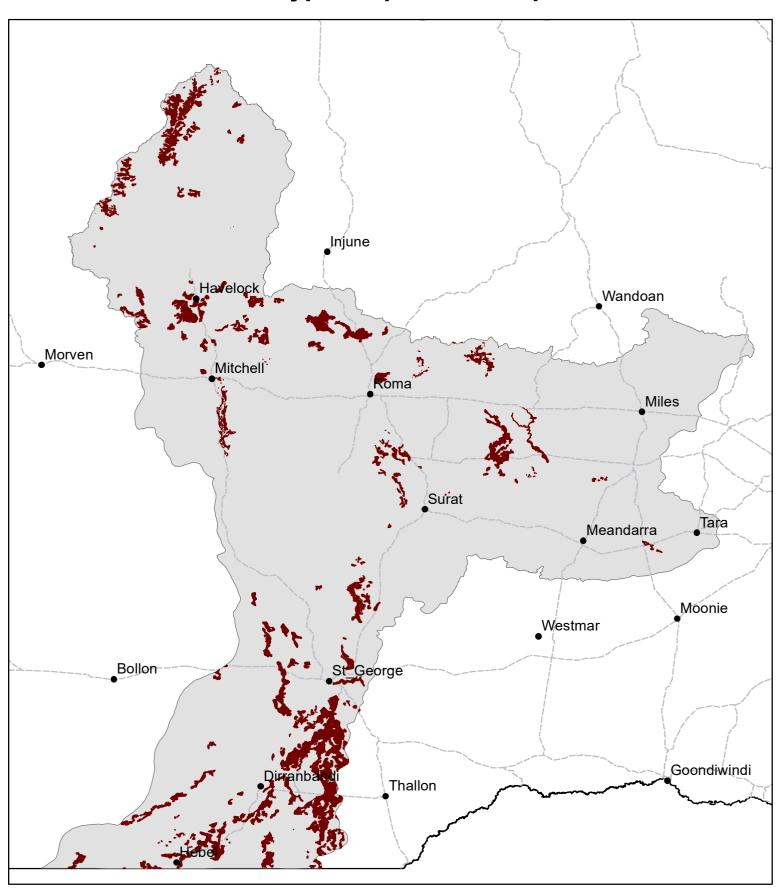
### **Regional Ecosystems**

6.5.17a, 6.5.19, 11.3.19, 11.5.4, 11.5.4a, 11.10.6, 11.10.6a, 11.10.9.

Land units; Map units; land resource areas, Soil associations Land Units (Galloway *et al* 1974) 7; Map Units (DPI 1984) 8, 19a; LRA, Soil Associations (DPI 1996) Cypress Pine Sands, 3a; LRA (DPI 1987) 10 – Macwood, 12 - Merivale.



### **MB06** Cypress pine on deep sands



Area of land type in region: 5%

Median rainfall (region): 400 – 615 mm Average rainfall (region): 438 – 630 mm

Area of land type with FPC: 57%

Median FPC: 15% Median TBA: 6 m2/ha



### Cypress pine on duplex soils



Landform

Undulating country.

**Woody vegetation** 

Cypress pine, poplar box, silver-leaved and /or narrow-leaved ironbark, bulloak, false sandalwood.

Expected pasture composition

\* Denotes non-native "Expected Pasture Composition" species.

Preferred

Silky umbrella grass, black speargrass, hairy panic, buffel grass\*.

Intermediate

Pitted bluegrass, barbwire grass, curly windmill grass, purple lovegrass.

Non-preferred

Wiregrasses (many-headed, Jericho, purple).

Legumes

Glycine pea, native indigo.

Suitable sown pastures

Rhodes grass, digit grass, tall finger grass, buffel grass, serradella, Wynn cassia, fine stem stylo.

Introduced weeds

Mother-of-millions, African lovegrass.

Soils

Soils are texture contrast with sandy surfaces over yellow-brown or red subsoils.

Description

**Surface:** Soft sandy loam; **Surface texture:** sand to loamy sand; **Subsoil texture:** light to medium clay.

Water availability

Very low.

Rooting depth

Depends on depth of surface soils (0.3-1 m).

Fertility

Low to very low total nitrogen; medium phosphorus.

Salinity

Low



#### Sodicity

Sodic subsoils.

pН

Surface is medium acid to neutral, neutral subsoils.

## Long-term carrying capacity information (A condition)

Based on fully watered area for 1AE = 450 kg animal consuming 8kg DM/day				
Median annual rainfall 546 – 561 mm				
Pasture type	Median tree cover	Median annual pasture growth	Safe annual utilisation pasture growth	LTCC
	(TBA m²/ha) (FPC %)	(DM kg/ha)	(%)	(ha/AE)
Native species	0 TBA/FPC	1940 - 1960	15%	10
	12 TBA 30 FPC	920 - 940	15%	21
Sown			20%	

### **Enterprise**

#### Breeding

## Land use and management recommendations

- Major use is state forest and apiculture.
- There are some low intensity grazing leases on native pastures in state forests.
- Not suitable for farming.
- Maintain surface cover to minimise erosion.

### Land use limitations

- Low levels of most nutrients, particularly nitrogen, and very low levels of available water in the shallower surface soils.
- Subsoils are poorly structured and sodic.
- Dense stands of broad-leaved plants (mulga fern, pimelea, pigweed) may limit pasture growth, productivity and be toxic to stock.

### Conservation features and related management

- Habitat for rare and threatened fauna including the pink cockatoo, woma python, golden-tailed gecko and little pied bat.
- Many species are found in these areas including birds (e.g. red-tailed black cockatoo, babblers, treecreepers, lorikeets, white-winged triller, speckled warbler); and reptiles (ground-dwelling and tree-living geckoes, litter skinks, burrowing skinks, small nocturnal red-naped and Dwyer's snakes).
- Timber harvesting, by removing the oldest and largest trees, can alter the structure and habitat of these woodlands.
- The distribution and abundance of cypress pine may reflect fire history as regular burning prevents regeneration of this species.
- Use of fire could assist in controlling woody weeds and enhance productivity of the land zone.

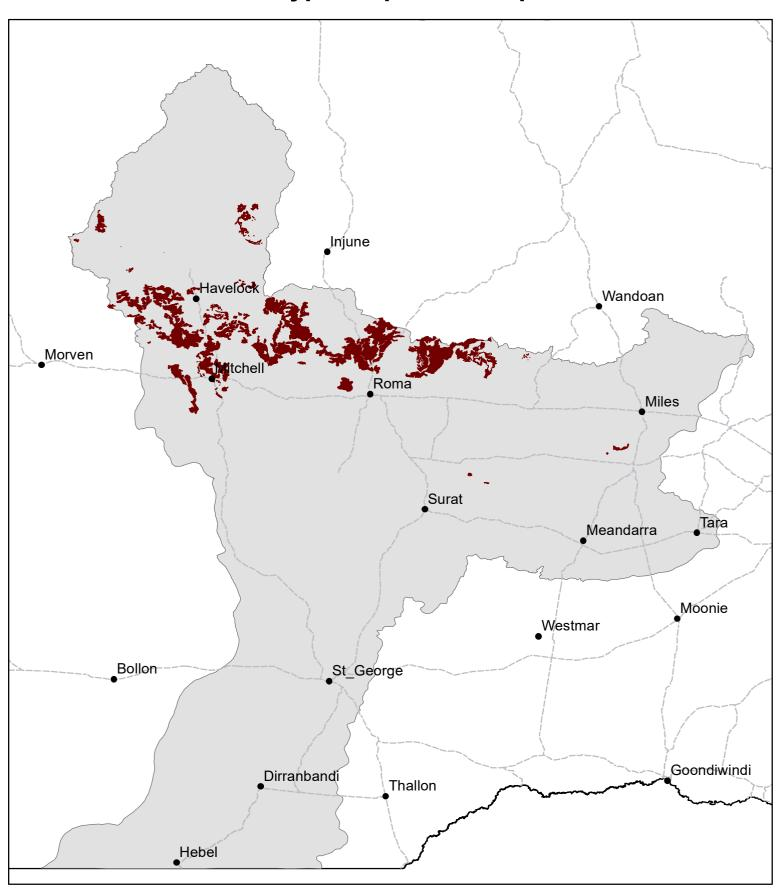
### **Regional Ecosystems**

6.3.17, 6.5.17, 11.5.20, 11.5.5, 11.5.5a, 11.10.11, 11.10.11a.

Land units; Map units; Land resource areas, Soil associations Land Units (Galloway *et al* 1974) 8, 29, 30; Map Units (DPI 1984) 19b; LRA, Soil Associations (DPI 1996) Cypress Pine Sands 3b; LRA (DPI 1987) 9 - Yuleba.



### MB07 Cypress pine on duplex soils



Area of land type in region: 3%

Median rainfall (region): 400 – 615 mm Average rainfall (region): 438 – 630 mm

Area of land type with FPC: 48%

Median FPC: 30% Median TBA: 12 m2/ha



### Hard mulga



Landform

Rolling hills and hard ridges with slopes of 2-8%.

**Woody vegetation** 

Mulga, lancewood, ironbark and bendee.

Expected pasture composition

\* Denotes non-native "Expected Pasture Composition" species.

Preferred

Mulga oats, mulga Mitchell grass, box grass, kangaroo grass.

Intermediate

Pitted bluegrass, curly windmill grass, mountain wanderrie grass.

Non-preferred

Rough speargrass, wiregrasses.

Legumes

Slender tick trefoil, native indigo, Birdsville indigo.

Suitable sown pastures

Not suitable for sown pastures

Introduced weeds

Soils Soils shallow to moderately deep (30–90 cm), stony or gravelly loamy red earths with areas of ironstone.

Description

**Surface:** Loamy hard surfaces; **Surface texture:** Sandy clay loam to clay loam; **Subsoil texture:** clay content may increase down profile to light clay; ironstone gravel common throughout profile.

Water availability

Low to medium.

Rooting depth

Shallow

Fertility

Very low (phosphorus, nitrogen, carbon).

Salinity

Very low

Sodicity

Non-sodic





#### pН

Acid to neutral throughout profile.

## Long-term carrying capacity information (A condition)

Based on fully watered area for 1AE = 450 kg animal consuming 8kg DM/day				
Median annual rainfall 552– 558 mm				
Pasture type	Median tree cover	Median annual pasture growth	Safe annual utilisation pasture growth	LTCC
	(TBA m²/ha) (FPC %)	(DM kg/ha)	(%)	(ha/AE)
Native species	0 TBA/FPC	1330 - 1410	15%	14 - 15
	6 TBA 15 FPC	750 - 810	15%	24 – 26

### **Enterprise**

Mixed sheep and cattle or adult wethers only.

## Land use and management recommendations

- Stock lightly during dry periods and post-drought to maintain ground cover.
- Any grass cover is better than none.
- Mulga fodder provides drought reserves.
- Wiregrasses often predominate in areas cleared of mulga.
- Opportunistic use of fire as management tool to control woody weeds.
- Maintenance of ground cover to minimise water and wind erosion and maximise rainfall use.
- Strip clearing is preferable to clearing of large areas to minimise erosion and degradation.

### Land use limitations

- Fragile grazing lands.
- Difficult to reclaim if degraded.
- Poor surface structure, soil acidity and stoniness limit mechanical treatment options.
- Dense stands of broad-leaved plants (mulga fern, pimelea, weir vine) may limit pasture growth, productivity and be toxic to stock.

### Conservation features and related management

- These areas provide potential habitat for rare and threatened fauna such as the pink cockatoo, woma python and yakka skink; and flora such as climbing caustic (Euphorbia sarcostemmoides).
- Hard mulga has been extensively cleared, and the remaining extent often has a highly modified structure and plant species composition.
- These areas can be heavily impacted by goats, which decimate the ground layer.
- Maintenance of vegetative cover is important in minimising excessive runoff and erosion of associated lands.
- Control of feral animals can help prevent degradation of the ground layer.

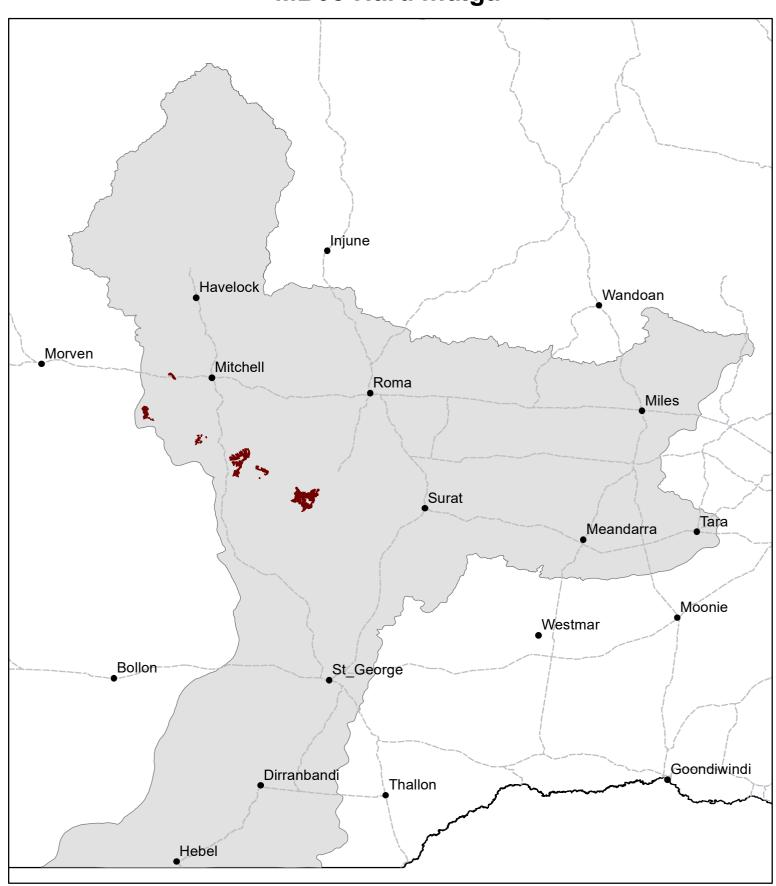
### **Regional Ecosystems**

6.7.1.

Land units; Map units; Land resource areas, Soil associations Land Units (Galloway *et al* 1974) 24; Map Units (DPI 1984) 3 (89), 43; LRA (DPI 1987) Areas of hard mulga may occur in isolated patches in 10 - Macwood, 11 - Straun, 4 - Coogoon.



### MB08 Hard mulga



Area of land type in region: 0.3% Median rainfall (region): 400 – 615 mm Average rainfall (region): 438 - 630 mm

Area of land type with FPC: 41%

Median FPC: 15% Median TBA: 6 m2/ha



### Mitchell grasslands



### Landform

Flat to gently undulating plains (1–3%).

### **Woody vegetation**

Commonly treeless, but may be associated with tree lines of myall, coolibah, poplar box, belah, whitewood or bauhinia along water courses and lower slopes.

Curly and hoop Mitchell grasses, Queensland bluegrass, yabila grass, silky browntop.

## Expected pasture composition

\* Denotes non-native "Expected Pasture Composition" species.

Preferred

ed

Intermediate

Non-preferred Feathe

Legumes

Annual grasses

Feathertop wiregrass, white speargrass.

Burr medic (naturalised), rhynchosia, emu foot, spurred vetch.

Native couch, small Flinders grass.

Native millet, early spring grass.

### Suitable sown pastures

Purple pigeon grass, Bambatsi, Angleton bluegrass, desmanthus, medic (barrel), Caatinga stylo. Leucaena where soils >120 cm. Short term (2 to 5 years) lucerne, burgundy bean, snail medic.

#### Introduced weeds

Noogoora burr, Bathurst burr, parthenium.

#### Soils

Soils are deep cracking self-mulching clays (black or brown vertosol).

Description

**Surface:** Strong and fine self-mulching; **Surface texture:** medium to heavy clay; **Subsoil texture:** medium to heavy clay.

Water availability

Rooting depth Less than 1 m.

Fertility

Low total nitrogen; low to moderate phosphorus.

Salinity

Low to medium.

Low to fair.

Sodicity

Sodic to strongly sodic below 30 cm.



рΗ

Neutral at surface, becoming strongly alkaline below 30 cm.

## Long-term carrying capacity information (A condition)

Based on fully watered area for 1AE = 450 kg animal consuming 8kg DM/day				
Median annual rainfall 450– 561 mm				
Pasture type	Median tree cover	Median annual pasture growth	Safe annual utilisation pasture growth	LTCC
	(TBA m²/ha) (FPC %)	(DM kg/ha)	(%)	(ha/AE)
Native species	0 TBA/FPC	1630 - 2670	30%	3.6 – 6.0
	7 TBA 18 FPC	920 - 1520	30%	6.4 – 11

### **Enterprise**

#### Finishing

## Land use and management recommendations

- Most of the Mitchell grass country is currently utilised for farming.
- Grazing on native pastures by cattle and some sheep does occur.
- Maintain surface cover to minimise erosion.
- In open areas, fire is only useful to remove older (rank) grass. Burning should occur only after adequate rainfall as a dry, hot fire could kill the grass.
- This land type has some potential for pasture improvement.

#### Land use limitations

- Subsoil sodicity is common.
- Soil erosion hazard when cultivated.
- Rooting depth (in some shallow soils).
- Establishment problems with some small seeded plants and pastures.
- Dense stands of burrs (galvanised) and broad-leaved plants (mintweed, mimosa, pigweed, darling pea) may limit pasture growth, productivity and be toxic to stock.

### Conservation features and related management

- The Mitchell grasslands provide habitat for rare and threatened flora species (austral toadflax, native hawk weeds, native thistle, lobed bluegrass, finger panic) and the endangered grey snake and the vulnerable Dunmall's snake.
- Deep soil cracks provide important refuges for mammals (e.g. common and striped faced dunnarts, common and narrow-nose planigales) and reptiles (e.g. earless dragons and soil-crack skink); whilst grassy ground cover is important for birds such as the brolga and bustards.
- Many birds (e.g. cockatiel, red-rumped parrot, corella) feed on the grasslands but nest elsewhere.
- Mitchell grasslands have been extensively modified through cultivation and grazing practices.
- Maintenance of ground cover in grasslands is important to minimise risk of sheet and gully erosion, reduce runoff, improve water quality and protect the wildlife habitat.
- Some areas are being degraded by weed infestation (e.g. parthenium). Vigilance in controlling weed and feral animals can help prevent the degradation of these areas.

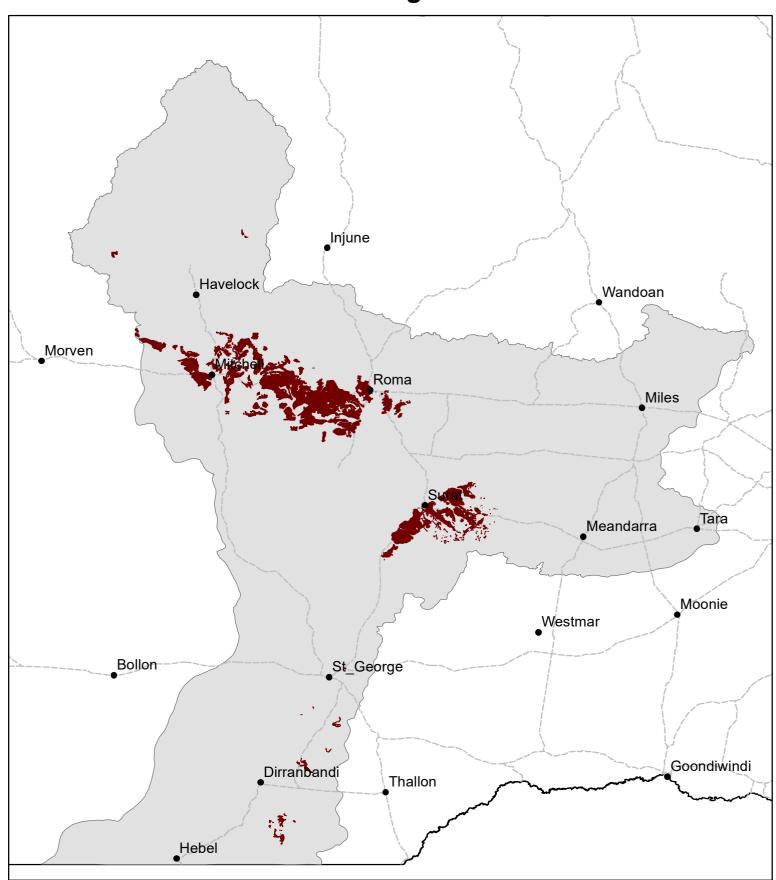
### **Regional Ecosystems**

11.9.3. 11.9.3a, 11.3.21, 11.8.11.

Land units; Map units; land resource areas, Soil associations Land Units (Galloway et al 1974) 14, 19; Map Units (DPI 1984) 66, 67; LRA, Soil Associations (DPI 1996) Rolling Downs, 6a, 6b; LRA (DPI 1987) 1 - Open Downs.



### **MB09 Mitchell grasslands**



Area of land type in region: 3%

Median rainfall (region): 400 – 615 mm Average rainfall (region): 438 – 630 mm

Area of land type with FPC: 9%

Median FPC: 18% Median TBA: 7 m2/ha



### Narrow-leaved ironbark



Landform

Plains to rises.

**Woody vegetation** 

Narrow-leaved ironbark, cypress pine, bulloak, silver-leaved ironbark, rusty gum, budgeroo and quinine.

**Expected pasture** composition

\* Denotes non-native "Expected Pasture Composition" species.

Preferred

Desert bluegrass, forest bluegrass, native oatgrass, black speargrass, kangaroo grass.

Intermediate

Pitted bluegrass, golden beard grass, bottlewasher grasses, barbwire grass.

Non-preferred

Wiregrasses (curled, kerosene, purple, many-headed), poverty grass, buck spinifex.

Legumes

Native indigo, Birdsville indigo, glycine pea, slender tick trefoil.

Suitable sown pastures

Not suitable for sown pastures.

Introduced weeds

African lovegrass.

Soils

A mix of shallow earths, deep sands and texture contrast soils.

Description

Surface: Hard-setting or loose; Surface texture: sandy loam; Subsoil texture: sandy loam to medium heavy clay.

Water availability

Very low.

Rooting depth

Less than 80 cm.

Fertility

Very low to low total nitrogen; very low to low phosphorus.



#### Salinity

Low

#### Sodicity

Subsoils sodic to strongly sodic.

рΗ

Acid to strongly acid throughout.

# Long-term carrying capacity information (A condition)

Based on fully watered area for 1AE = 450 kg animal consuming 8kg DM/day				
Median annual rainfall 546 – 615 mm				
Pasture type	Median tree cover	Median annual pasture growth	Safe annual utilisation pasture growth	LTCC
	(TBA m²/ha) (FPC %)	(DM kg/ha)	(%)	(ha/AE)
Native species	0 TBA/FPC	2410 - 2890	20%	5.1 – 6.1
	13 TBA 32 FPC	1170 - 1500	20%	10 – 12

### **Enterprise**

#### Breeding

## Land use and management recommendations

- Low intensity grazing of cattle on mainly native pastures.
- Not suitable for cropping.
- Suitable in some areas for pasture improvement with careful management.

#### Land use limitations

- Main limitation is the gravel and stone throughout the profile.
- · Shallow soil.
- Subsoils are sodic to strongly sodic, highly dispersible and prone to erosion if exposed.
- Hard-setting surface.
- · Regrowth.
- Dense stands of burrs (galvanised) and broad-leaved plants (mulga fern, pimelea, weir vine, pigweed) may limit pasture growth, productivity and be toxic to stock.

### Conservation features and related management

- These woodlands provide habitat for rare and threatened flora species (e.g. Dodonaea macrossanii, Chinchilla wattle) and fauna (e.g. glossy black-cockatoo, brigalow scaly-foot, collared delma and little pied bat).
- The areas support a high diversity of birds (e.g. honeyeaters, thornbills, flycatchers, babblers, varied sittella, yellow-tailed black cockatoo), and ground-dwelling mammals (e.g. native mice and red-necked wallabies), particularly where a good cover of native grasses is maintained. Koalas, brushtail possums and gliders (e.g. yellow-bellied, squirrel, sugar and feathertail) can also be found where there are mature, hollow-bearing trees available for nesting.
- Use of a combination of soil conservation techniques will help minimise the risk of soil
  erosion on these skeletal, sodic soils.
- Careful management of grazing pressure and maintenance of ground cover is important to minimise risk of sheet and gully erosion, reduce runoff and protect the wildlife habitat.

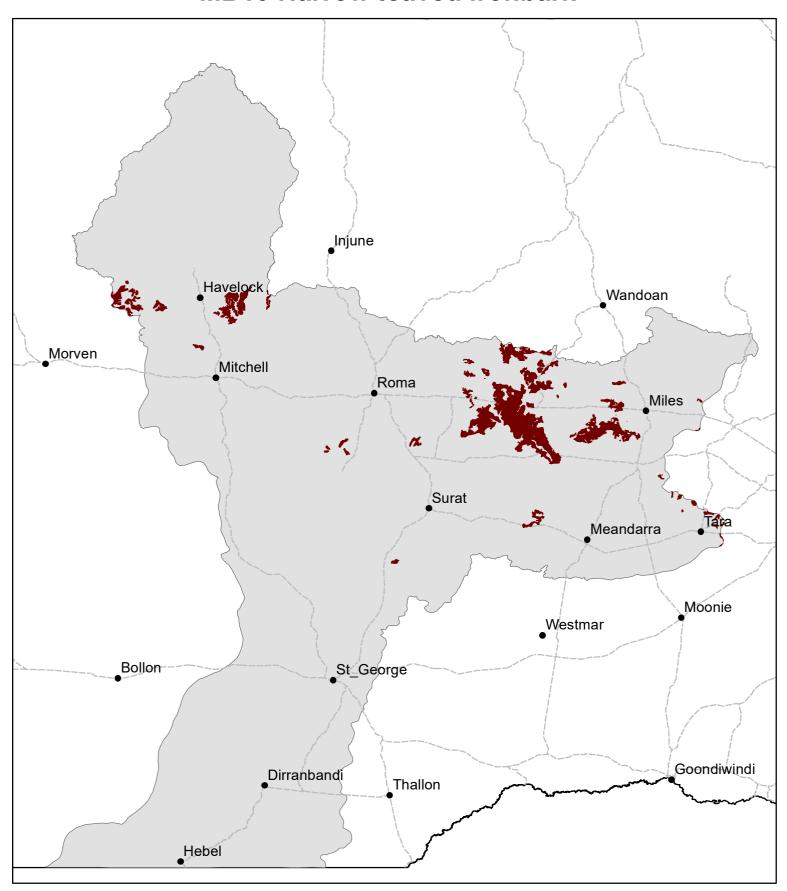
### **Regional Ecosystems**

11.5.1, 11.5.9a, 11.10.1d, 11.10.4.

Land units; Map units; Land resource areas; Soil associations Land Units (Galloway *et al* 1974) 20, 2; LRA, Soil Associations (DPI 1996) Light Forests, 9b; LRA (DPI 1987) 3 - Amby (along dividing range).



### **MB10 Narrow-leaved ironbark**



Area of land type in region: 3%


Median rainfall (region): 400 – 615 mm Average rainfall (region): 438 – 630 mm

Area of land type with FPC: 68%

Median FPC: 32% Median TBA: 13 m2/ha



## Poplar box on alluvial plains



Back plains, levees and terraces generally not flooded, slopes <1%.

\* Denotes non-native "Expected Pasture Composition" species.

Poplar box, belah, bulloak, boonaree, bauhinia, false sandalwood, wilga.

Forest bluegrass, desert bluegrass, Queensland bluegrass, buffel grass\*.

Mitchell grasses (hoop, curly), pitted bluegrass, tall chloris, curly windmill grass, purple

Rhodes grass, buffel grass, creeping bluegrass, Gatton panic, Caatinga stylo, medic

### Landform

**Woody vegetation** 

Expected pasture composition

Preferred

Intermediate

Non-preferred

Legumes

Suitable sown pastures

Introduced weeds

Soils

Description

Water availability

Rooting depth Fertility

Salinity

Sodicity

pН

Soils are deep texture contrast (sodosol).

lovegrass, box grass.

Constitue deep texture contrast (soccost)

Noogoora burr, Lippia, mother-of-millions.

Five-minute grass, wiregrasses (purple, Jericho).

Grey rattlepod, glycine pea, native sensitive plant.

(barrel, Toreador). Flooded areas: Bambatsi, Angleton grass.

**Surface:** Firm to hard-setting **Surface texture:** clay loam, loam or sandy clay loam; **Subsoil texture:** medium clay to medium heavy clay.

Low

Shallow due to sodicity and salinity.

Low to moderate total nitrogen; low to high phosphorus.

Medium in subsoil, becoming very high to extreme in deep subsoil.

Subsoils strongly sodic.

Surface pH slightly acid, subsoils alkaline.

Queensland Government

# Long-term carrying capacity information (A condition)

Based on fully watered area for 1AE = 450 kg animal consuming 8kg DM/day						
Median annual rai	Median annual rainfall 469 – 615 mm					
Pasture type Median tree cover Median annual pasture growth Safe annual utilisation pasture growth						
	(TBA m²/ha) (FPC %)	(DM kg/ha)	(%)	(ha/AE)		
Native species	0 TBA/FPC	2370 - 3040	25%	3.8 – 4.9		
	10 TBA 25 FPC	1130 - 1660	25%	7.3 – 10		
Sown			30%			

### **Enterprise**

### Growing and finishing.

# Land use and management recommendations

- Suitable for grazing native and sown pastures.
- Fodder crops are grown while developing and renovating land.

#### Land use limitations

- Shallow effective rooting depth due to relatively impermeable subsoils which are strongly sodic and very saline.
- Low plant water availability.
- High erosion risk as subsoils are highly dispersible.
- Poplar box regrowth problem.
- Management of woody weed control is difficult as control methods usually not cost effective.
- Maybe subject to seasonal flooding on valley floors.
- Dense stands of pigweed may limit pasture growth, productivity and be toxic to stock.

### Conservation features and related management

- These alluvial poplar box woodlands provide habitat for rare and threatened flora species (e.g. *Homopholis belsonii*), and fauna (e.g. greater long-eared bat, little pied bat and squatter pigeon).
- This land type can have support a high diversity of fauna including birds (e.g. brown treecreeper, kingfishers, honeyeaters and thornbills); brushtail possums, sugar gliders and many insectivorous bats that use mature trees with hollows; a variety of geckoes, dragons and litter skinks that use logs and fallen woody material; echidnas, and sometimes koalas. Rufous bettongs are present where there are few (or no) foxes and a good groundcover of tussock grasses.
- Poplar box woodlands have been extensively cleared and modified.
- Invasion and regrowth can cause high understorey shrub densities (e.g. currant bush, Ellangowan poison bush).
- Careful management of grazing pressure and maintenance of ground cover is important to minimise risk of sheet and gully erosion, reduce runoff and protect the wildlife habitat.
- Use of fire could assist in controlling woody weeds and enhance productivity and habitat potential of the land type.
- Control of feral animals such as pigs and foxes can help to protect native wildlife in this habitat.

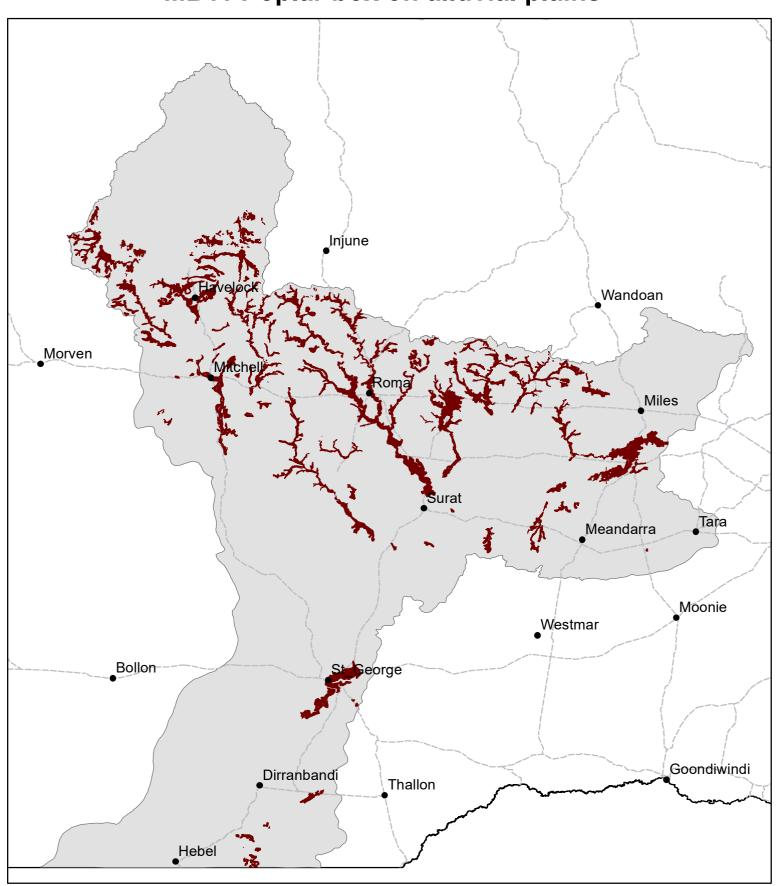
### **Regional Ecosystems**

 $6.3.18,\,11.3.2,\,11.3.5,\,11.3.18,\,11.3.20,\,11.3.26,\,11.4.10,\,11.4.12.$ 

Land units; Map units; Land resource areas; Soil associations Land Units (Galloway *et al* 1974) 62, 64, 68; Map Units (DPI 1984) 23, 24; LRA, Soil Associations (DPI 1996) Clay Alluvial Plains, Bogandilla 1b, 1c; LRA (DPI 1987) 4 – Coogoon, 5 - Tartulla (minor).



### MB11 Poplar box on alluvial plains



Area of land type in region: 5%

Median rainfall (region): 400 – 615 mm Average rainfall (region): 438 – 630 mm

Area of land type with FPC: 34%

Median FPC: 25% Median TBA: 10 m2/ha



### Poplar box on duplex soils



Landform

Undulating; slopes 0.5-2.5%.

**Woody vegetation** 

Poplar box, belah, wilga, brigalow, false sandalwood, limebush, scrub leopardwood.

Expected pasture composition

\* Denotes non-native "Expected Pasture Composition" species.

Preferred

Desert bluegrass, Queensland bluegrass, cotton panic, kangaroo grass, buffel grass\*.

Intermediate

Pitted bluegrass, slender chloris, golden beard grass, curly windmill grass, native millet, early spring grass, box grass.

Non-preferred

Granite lovegrass, five-minute grass, wiregrasses (Jericho, purple, dark).

Legumes

Glycine pea, slender tick trefoil, emu foot, native sensitive plant.

Suitable sown pastures

Buffel grass, creeping bluegrass, Rhodes grass, digit grass, medic (barrel, Toreador), Caatinga stylo.

**Introduced weeds** 

Mother-of-millions, African boxthorn, African lovegrass.

Soils

Deep, brown or grey texture contrast soils (sodosol).

Description

**Surface:** Firm to hard-setting; **Surface texture:** sand to sandy clay loam; **Subsoil texture:** light to medium clay.

Water availability

Low

Rooting depth

Moderate

Fertility

Low to very low total nitrogen; low to moderate phosphorus.

Salinity

Subsoil very highly saline.



Subsoil sodic to strongly sodic.

Hq

Surface neutral and subsoil strongly to very strongly alkaline.

### Long-term carrying capacity information (A condition)

Based on fully watered area for 1AE = 450 kg animal consuming 8kg DM/day						
Median annual ra	Median annual rainfall 546 – 561 mm					
Pasture type	Pasture type Median tree cover Median annual pasture growth Safe annual utilisation pasture growth					
	(TBA m²/ha) (FPC %)	(DM kg/ha)	(%)	(ha/AE)		
Native species	0 TBA/FPC	2080 - 2100	25%	5.6		
	9 TBA 23 FPC	990 - 1010	25%	12		

### **Enterprise**

Breeding and growing.

### Land use and management recommendations

- Predominately grazing of cattle on native pastures.
- Suitable for pasture improvement in some areas.
- Contour banks are required on roads/tracks to control erosion.
- Unsuitable for cropping.

### Land use limitations

- Low soil fertility, low soil moisture storage, shallow effective rooting depth.
- Highly erodible soils.
- High levels of regrowth.
- Hard-setting surface soils.
- Germination problems may be encountered as surface sets hard when dry.
- Root growth may be inhibited, and water and air movement restricted, due to sodic and relatively impermeable subsoils.
- Dense stands of burrs (galvanised) and broad-leaved weeds (mulga fern, pigweed, weir vine) may limit pasture growth, productivity and be toxic to stock.

### **Conservation features** and related management

- These alluvial poplar box woodlands provide habitat for rare and threatened flora species (e.g. Homopholis belsonii), and fauna (e.g. greater long-eared bat, little pied bat and squatter pigeon).
- This land type can have support a high diversity of fauna including birds (e.g. brown treecreeper, kingfishers, honeyeaters and thornbills); brushtail possums, sugar gliders and many insectivorous bats that use mature trees with hollows; a variety of geckoes, dragons and litter skinks that use logs and fallen woody material; echidnas, and sometimes koalas. Rufous bettongs are present where there are few (or no) foxes and a good groundcover of tussock grasses.
- Poplar box woodlands have been extensively cleared and modified for cropping or grazing use.
- Invasion and regrowth can cause high understorey shrub densities (e.g. currant bush, Ellangowan poison bush).
- Careful management of grazing pressure and maintenance of ground cover is important to minimise risk of sheet and gully erosion, reduce runoff and protect the wildlife habitat.
- Use of fire could assist in controlling woody weeds and enhance productivity and habitat potential of the land type.
- Control of feral animals such as pigs and foxes can help to protect native wildlife in this habitat.

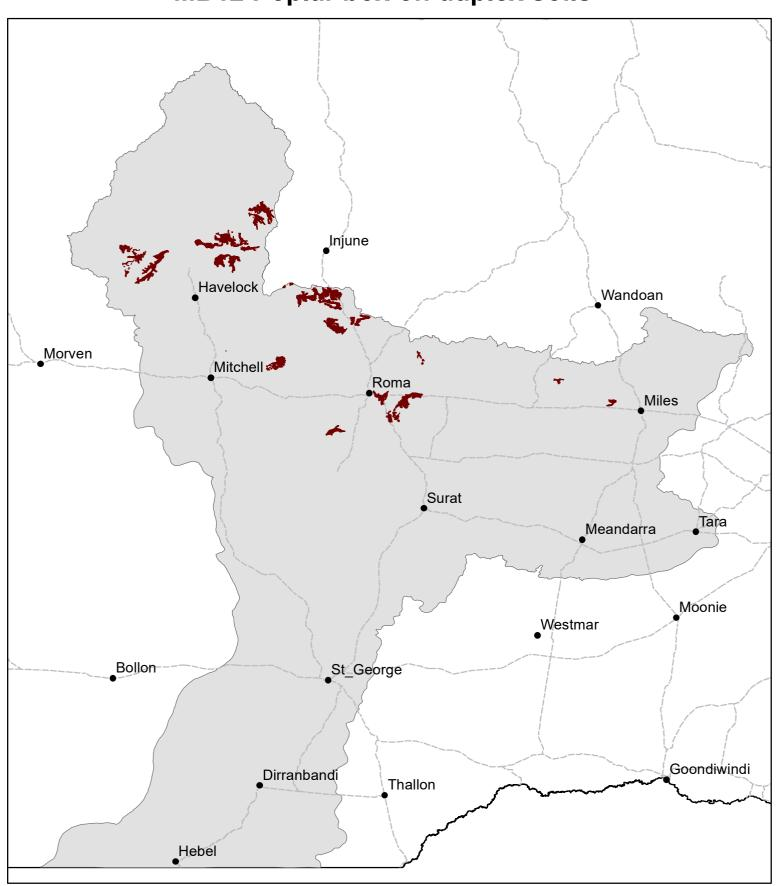
**Regional Ecosystems** 

Land units; Map units; Land resource areas. Soil associations 11.4.7, 11.4.10, 11.9.7.

Land Units (Galloway et al 1974) 33; LRA, Soil Associations (DPI 1996) Poplar Box Rises Coalbah 8a, 8b; Land Resource Areas (DPI 1987) 5 - Tartulla (minor area), 2 - Brigalow Upland (minor area).



### MB12 Poplar box on duplex soils



Area of land type in region: 1%

Median rainfall (region): 400 – 615 mm Average rainfall (region): 438 – 630 mm

Area of land type with FPC: 20%

Median FPC: 23% Median TBA: 9 m2/ha



### Poplar box and silver-leaved ironbark



### Landform

Upper slopes and crests of rolling hills.

### **Woody vegetation**

Silver-leaved ironbark, poplar box, narrow-leaved ironbark, white cypress pine, mountain coolibah, bulloak, and kurrajong.

### **Expected pasture** composition

\* Denotes non-native "Expected Pasture Composition" species.

Preferred

Forest bluegrass, Queensland bluegrass, native oatgrass, kangaroo grass, buffel grass\*.

Intermediate

Pitted bluegrass, golden beard grass, barbwire grass, bottlewasher grasses.

Non-preferred

Wiregrass (curled, purple wiregrass, many-headed), poverty grass, buck spinifex.

Annual grasses

Kerosene (non-preferred).

Legumes

Native indigo, Birdsville indigo.

### Suitable sown pastures

Rhodes grass, creeping bluegrass, buffel grass, digit grass, tall finger grass, medic (barrel, Toreador), Caatinga stylo.

### Introduced weeds

Mother-of-millions.

### Soils

Soils range from stony, grey clays to clayey texture contrast soils.

Description

Surface: Firm to hard-setting; Surface texture: sandy loam; Subsoil texture: sandy clay loam to light clay.

Water availability

Very low to low.

Rooting depth

Variable with slope position, but generally 80-130 cm.

Fertility

Low to moderate total nitrogen; extremely low to very low phosphorus.

Salinity

Moderate below 60-90 cm.



рΗ

High below 30 cm.

Medium acid to strongly acid throughout.

# Long-term carrying capacity information (A condition)

Based on fully watered area for 1AE = 450 kg animal consuming 8kg DM/day					
Median annual ra	infall 469 – 580 mi	m			
Pasture type Median tree cover Median annual pasture growth Safe annual utilisation pasture growth					
	(TBA m²/ha) (FPC %)	(DM kg/ha)	(%)	(ha/AE)	
Native species	0 TBA/FPC	2990 - 3040	20%	4.8 – 5.1	
	11 TBA 27 FPC	1470 - 1860	20%	7.9 – 9.9	

### **Enterprise**

Breeding and growing.

# Land use and management recommendations

- Suitable mainly for grazing of native and improved pastures.
- Contour banks are required on tracks to control erosion.

#### Land use limitations

- Subsoil sodicity is common, low moisture storage.
- Low fertility and low water holding capacity in root zone.
- Hard-setting surface soils.
- High levels of regrowth.
- The saw fly, Platypsectra interrupta, is an insect which has produced poisoning in cattle. The saw flies descend from trees, primarily from silver-leaved ironbark, onto the ground where they die and decompose. Cattle apparently acquire a taste for these dead and decomposing larvae. It is thought that the unusual craving is due to a phosphorus and/or protein deficiency. To date, the removal of cattle from infected areas or the destruction of the silver-leaved ironbark in selected areas has been the only means of control.
- Dense stands of burrs (galvanised) and broad-leaved weeds (mulga fern, pigweed, pimelea, weir vine) may limit pasture growth, productivity and be toxic to stock.

### Conservation features and related management

- These grassy woodlands can provide habitat for rare and threatened species (pink cockatoo, squatter pigeon, leaden delma, yakka skink, little pied bat); and woodland-dependant birds (e.g. grey-crowned babbler, brown treecreeper, finches).
- Mature trees provide hollows for fauna especially nesting birds, possums and gliders, and some hollow-dwelling reptiles like the freckled monitor (a small goanna) and the pale-headed snake.
- This land type has been prone to extensive clearing, and modification to the structure of the tree canopy has occurred by the removal of many of the larger hollow-bearing silver-leaved ironbark trees.
- Careful management of grazing pressure and maintenance of ground cover is important to minimise risk of sheet and gully erosion, reduce runoff and protect the wildlife habitat. Use of fire could assist in controlling woody weeds and enhance productivity and habitat potential of the land type.

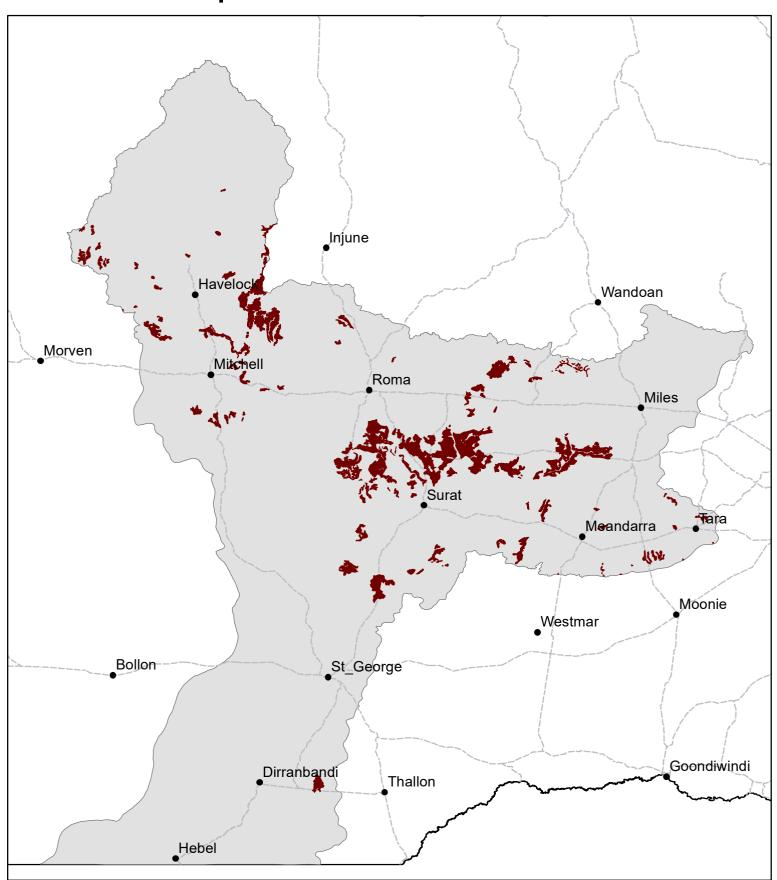
### **Regional Ecosystems**

11.9.2, 11.10.7, 11.10.7a.

Land units; Map units; Land resource areas; Soil associations Land Units (Galloway *et al* 1974) 25; Map Units (DPI 1984) 19b; LRA, Soil Associations (DPI 1996) Light Forest, 9b Flinton; LRA (DPI 1987) 3 – Amby, 11 – Straun, 7 - Bymount (minor).



### MB13 Poplar box and silver-leaved ironbark



Area of land type in region: 4%

Median rainfall (region): 400 – 615 mm Average rainfall (region): 438 – 630 mm

Area of land type with FPC: 42%

Median FPC: 27% Median TBA: 11 m2/ha



## Poplar box with mulga understorey



### Landform

Plains to undulating hills with slopes to 4%.

### **Woody vegetation**

Poplar box, mulga, silver-leaved ironbark, false sandalwood, currant bush.

## Expected pasture composition

\* Denotes non-native "Expected Pasture Composition" species.

Preferred

Desert bluegrass, Queensland bluegrass, cotton panic, black speargrass, mulga oats, mulga Mitchell grass, kangaroo grass, hairy panic, buffel grass\*.

Intermediate

Pitted bluegrass, golden beard grass, silky umbrella grass, mountain wanderrie grass, curly windmill grass, silky browntop, box grass, spinifex.

Non-preferred Legumes Bottlewasher grasses, cane panic, rough speargrass, five-minute grass, buck spinifex.

Slender tick trefoil, native indigo, Birdsville indigo, glycine pea.

## Suitable sown pastures

Buffel grass, Indian bluegrass.

### Introduced weeds

African boxthorn.

Low to moderate.

Soils

Soils are shallow to moderately deep gravelly red earths.

Description

**Surface:** Hard-setting; **Surface texture:** light sandy clay loam to clay loam; **Subsoil texture:** sandy light to medium clay, red, yellow or grey in colour.

Water availability

Low

Rooting depth

Low to moderate total nitrogen, low to moderate phosphorus.

Fertility Salinity

Low

Sodicity

Non-sodic

рΗ

Generally neutral to acid, increasing with depth.



# Long-term carrying capacity information (A condition)

Based on fully watered area for 1AE = 450 kg animal consuming 8kg DM/day						
Median annual ra	Median annual rainfall 450 – 469 mm					
Pasture type Median tree cover Median annual pasture growth Safe annual utilisation pasture growth						
	(TBA m²/ha) (FPC %)	(DM kg/ha)	(%)	(ha/AE)		
Native species	0 TBA/FPC	1060 - 1300	25%	9.0 - 11		
	7 TBA 18 FPC	570 - 750	25%	16 – 21		

### **Enterprise**

### Breeding ewes and cows.

# Land use and management recommendations

- Suitable for low intensity grazing of sheep and cattle.
- Limited potential for pasture improvement with careful management.
- Pastures respond to light to moderate falls of rain (25–50 mm) in areas that receive runoff and have higher productive potential than surrounding lands.
- Can be developed with sown pastures if phosphorus levels are adequate (>20 mg/kg).
- Use fire judiciously as a management tool to control woody weeds.
- Strip clearing is preferable to clearing of large areas to minimise erosion and degradation.
- Maintenance of ground cover to minimise shrub invasion and wind and water (gully)
  erosion.

#### Land use limitations

- Rapid decline and soil physical deterioration follows clearing or overgrazing.
- Regrowth and high shrub densities can limit productivity.
- Low soil fertility, low soil moisture storage.
- Dense stands of burrs (galvanised) and broad-leaved weeds (weir vine, mulga fern, pigweed, pimelea) may limit pasture growth, productivity and be toxic to stock.

### Conservation features and related management

- This land type can support a high diversity of fauna including birds (e.g. brown treecreeper, rainbow bee-eater, red-backed kingfisher, honeyeaters and thornbills) and many insectivorous bats (e.g. broad-nosed, little forest and long-eared bats).
- Mammals such as sugar glider, swamp wallaby and dunnarts (carnivorous marsupialmice) can be found here.
- The presence of logs and fallen woody material can provide habitat for a variety of reptiles, including geckoes (wood, velvet and dtella geckoes), legless lizards, burrowing skinks and dragon lizards (e.g. Burn's lash-tail).
- Poplar box woodlands have been extensively cleared and modified.
- Invasion and regrowth can cause high understorey shrub densities (e.g. currant bush, Ellangowan poison bush).
- Careful management of grazing pressure and maintenance of ground cover is important to minimise risk of sheet and gully erosion, reduce runoff and protect the wildlife habitat.
- Use of fire could assist in controlling woody weeds and enhance productivity and habitat potential of the land type.
- Control of feral animals such as pigs and foxes can help to protect native wildlife in this habitat.

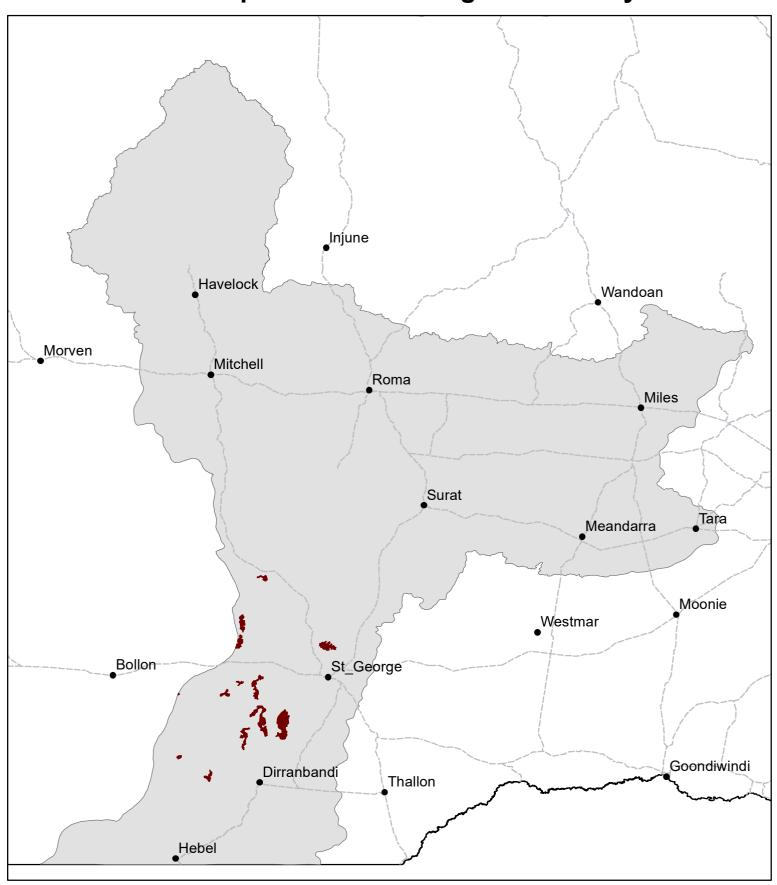
### **Regional Ecosystems**

6.5.2, 6.5.3, 11.5.13.

Land units; Map units; Land resource areas, Soil associations Land Units (Galloway *et al* 1974) 23, 24; Map Units (DPI 1984) 20 (43); LRA, Soil Associations (DPI 1996) Light Forests 9a; LRA (DPI 1987) 4 - Coogoon (minor), 10 – Macwood, 11 - Straun (minor).



### MB14 Poplar box with mulga understory



Area of land type in region: 0.4% Median rainfall (region): 400 – 615 mm Average rainfall (region): 438 – 630 mm

Area of land type with FPC: 52%

Median FPC: 18% Median TBA: 7 m2/ha



## Poplar box with sandalwood understorey



Landform

Flat to undulating.

**Woody vegetation** 

Poplar box, silver-leaved ironbark, false sandalwood, ironwood, boonaree, butter bush, currant bush.

**Expected pasture** composition \* Denotes non-native "Expected Pasture Composition" species.

Preferred

Intermediate

Neverfail, curly windmill grass, pitted bluegrass, early spring grass, golden beard grass,

Non-preferred

Wiregrasses (curled, purple, Jericho), white speargrass, fairy grass.

Annual grasses

Button grass.

Legumes

Grey rattlepod.

Suitable sown pastures

Creeping bluegrass, digit grass, tall finger grass, buffel grass, Caatinga stylo, medic (barrel, Toreador).

Introduced weeds

African box thorn, African lovegrass, mother-of-millions.

Soils

Reddish brown, hard-setting texture contrast soils.

Description

Surface: Structureless and hard-setting; Surface texture: sandy clay loam; Subsoil texture: light medium to medium clay.

Water availability

Iow

Rooting depth

Moderate

**Fertility** 

Very low total nitrogen; low phosphorus.

Salinity

Deep subsoils medium to highly saline.



Subsoils strongly sodic.

рН

Slightly to strongly acid pH, rising to strongly alkaline in subsoil. Some profiles may become strongly acid in deep subsoil.

# Long-term carrying capacity information (A condition)

Based on fully watered area for 1AE = 450 kg animal consuming 8kg DM/day						
Median annual ra	Median annual rainfall 546 – 558 mm					
Pasture type Median tree cover Median annual pasture growth Safe annual utilisation pasture growth						
	(TBA m²/ha) (FPC %)	(DM kg/ha)	(%)	(ha/AE)		
Native species	0 TBA/FPC	1830 - 1950	25%	6.0 – 6.4		
	7 TBA 18 FPC	760 - 790	25%	15		

### **Enterprise**

Breeding and growing.

# Land use and management recommendations

• Predominantly cattle grazing on native and improved pastures.

Unsuitable for cropping.

### Land use limitations

- Low soil fertility.
- Low soil moisture storage.
- Management of these soils is affected by low plant available water capacity, seedbed conditions that are less than optimal and a high erosion risk.
- Problems with soil erosion occur because of the high erodibility of the surface soil.
- Management of woody weed regrowth is difficult because control measures are usually not cost effective
- Dense stands of burrs (galvanised) and broad-leaved weeds (mulga fern, pigweed, pimelea) may limit pasture growth, productivity and be toxic to stock.

### Conservation features and related management

- This land type can support a high diversity of fauna including birds (e.g. brown treecreeper, rainbow bee-eater, red-backed kingfisher, honeyeaters and thornbills) and many insectivorous bats (e.g. broad-nosed, little forest and long-eared bats).
- Mammals such as sugar glider, swamp wallaby and dunnarts (carnivorous marsupial-mice) can be found here.
- The presence of logs and fallen woody material can provide habitat for a variety of reptiles, including geckoes (wood, velvet and dtella geckoes), legless lizards, burrowing skinks and dragon lizards (e.g. Burn's lash-tail).
- Poplar box woodlands have been extensively cleared and modified. Invasion and regrowth can cause high understorey shrub densities (e.g. currant bush, Ellangowan poison bush).
- Careful management of grazing pressure and maintenance of ground cover is important to minimise risk of sheet and gully erosion, reduce runoff and protect the wildlife habitat.
- Use of fire could assist in controlling woody weeds and enhance productivity and habitat potential of the land type.
- Control of feral animals such as pigs and foxes can help to protect native wildlife in this habitat.

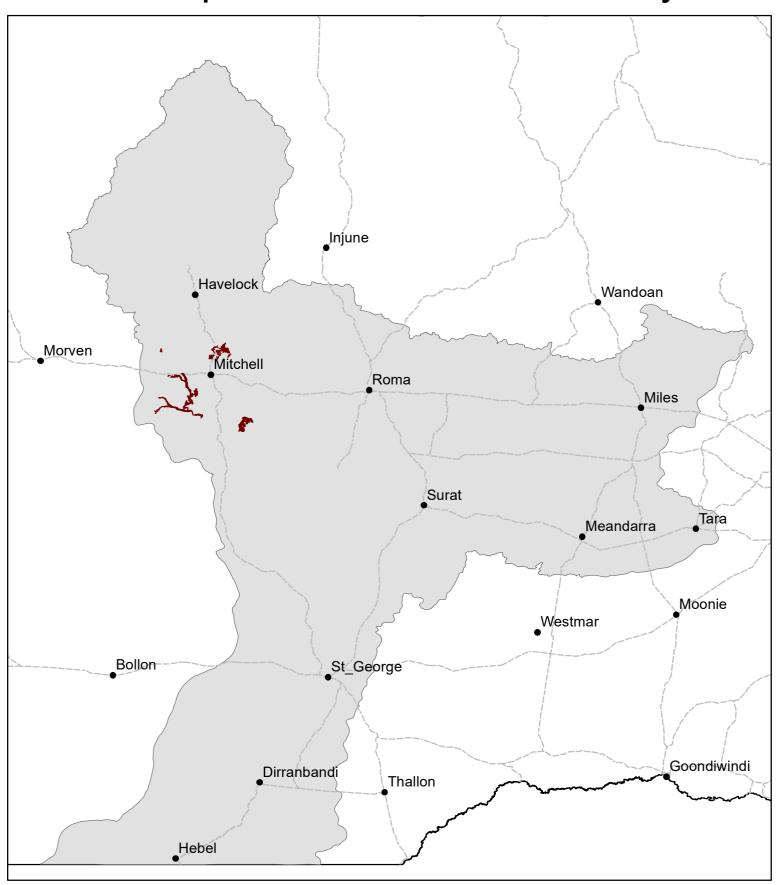
### Regional Ecosystems

11.4.12, 11.4.12a, 11.9.7a.

Land units; Map units; Land resource areas; Soil associations Land Units (Galloway et al 1974) 26; Map Units (DPI 1984) 19, 20 (43), 23, 24; LRA, Soil Associations (DPI 1996) Polar Box Rises, 8a Weengallon; (DPI 1987) 3 - Amby (minor) 5 - Tartulla (minor), 4 - Coogoon.



### **MB15** Poplar box with sandalwood understory



Area of land type in region: 0.1% Median rainfall (region): 400 – 615 mm Average rainfall (region): 438 – 630 mm

Area of land type with FPC: 17%

Median FPC: 18% Median TBA: 7 m2/ha



## Poplar box and brigalow



Landform

Undulating, slopes to 4%.

**Woody vegetation** 

Poplar box, brigalow, belah, false sandalwood, leopardwood, currant bush.

Expected pasture composition

\* Denotes non-native "Expected Pasture Composition" species.

Preferred

Queensland bluegrass, cotton panic, buffel grass\*.

Intermediate

Pitted bluegrass, tall chloris, curly windmill grass, brigalow grass, box grass, early spring grass.

Non-preferred

Purple wiregrass, curled wiregrass, barbwire grass.

Legumes

Glycine pea.

Suitable sown pastures

Creeping blue grass, Gatton panic, digit grass, tall finger grass, buffel grass, Rhodes grass, medic (barrel, Toreador), Caatinga stylo.

Introduced weeds

Mother-of-millions, prickly pear, African boxthorn.

Soils

Deep reddish brown texture contrast soils.

Description

**Surface:** Hard-setting; **Surface texture:** sand to sandy clay loam; **Subsoil texture:** sandy clay.

Water availability

Low to very low.

Rooting depth

Approximately 60 cm.

Fertility

Low total nitrogen; very low to low phosphorus.

Salinity

Very low.





Non sodic at the surface; highly sodic in deep subsoil.

pΗ

Neutral to acid.

### Long-term carrying capacity information (A condition)

Based on fully watered area for 1AE = 450 kg animal consuming 8kg DM/day						
Median annual ra	Median annual rainfall 400 – 563 mm					
Pasture type Median tree cover Median annual pasture growth Safe annual utilisation pasture growth						
	(TBA m²/ha) (FPC %)	(DM kg/ha)	(%)	(ha/AE)		
Native species	0 TBA/FPC	1740 - 2900	25%	4.0 – 6.7		
	9 TBA 22 FPC	740 - 1380	25%	8.5 – 16		

### **Enterprise**

Growing and finishing.

# Land use and management recommendations

Predominantly cattle grazing on native and improved pastures.

#### Land use limitations

- · Highly erodible.
- Regrowth.
- Hard-setting.
- Highly sodic at depth.
- Dense stands of burrs (galvanised) and broad-leaved weeds (mintweed, pigweed, pimelea) may limit pasture growth, productivity and be toxic to stock.

### Conservation features and related management

- Brigalow woodlands with an overstorey of poplar box are habitat for a wide range of rare and threatened fauna including birds (e.g. glossy black-cockatoo, painted honeyeater, black-chinned honeyeater); mammals (greater long-eared bat, little pied bat); reptiles (collared delma, brigalow scaly-foot, golden-tailed gecko); frogs (rough frog); and insects (imperial hairstreak butterfly).
- Often these areas support a high diversity of birds (e.g. yellow-tailed back-cockatoo, red-winged parrot, many honeyeaters, thornbills, speckled warbler, grey-crowned babbler, spotted bowerbird); and reptiles (e.g. velvet geckos, slider skinks, striped skinks).
- Some areas are prone to scalding and many areas have been extensively cleared for cropping and pasture. The threatened plant ooline can sometimes occur in this community.
- Careful management of grazing pressure and maintenance of ground cover is important to minimise risk of sheet and gully erosion, reduce runoff and protect the wildlife habitat.
- Use of fire could assist in controlling woody weeds and enhance productivity and habitat potential of the land type.

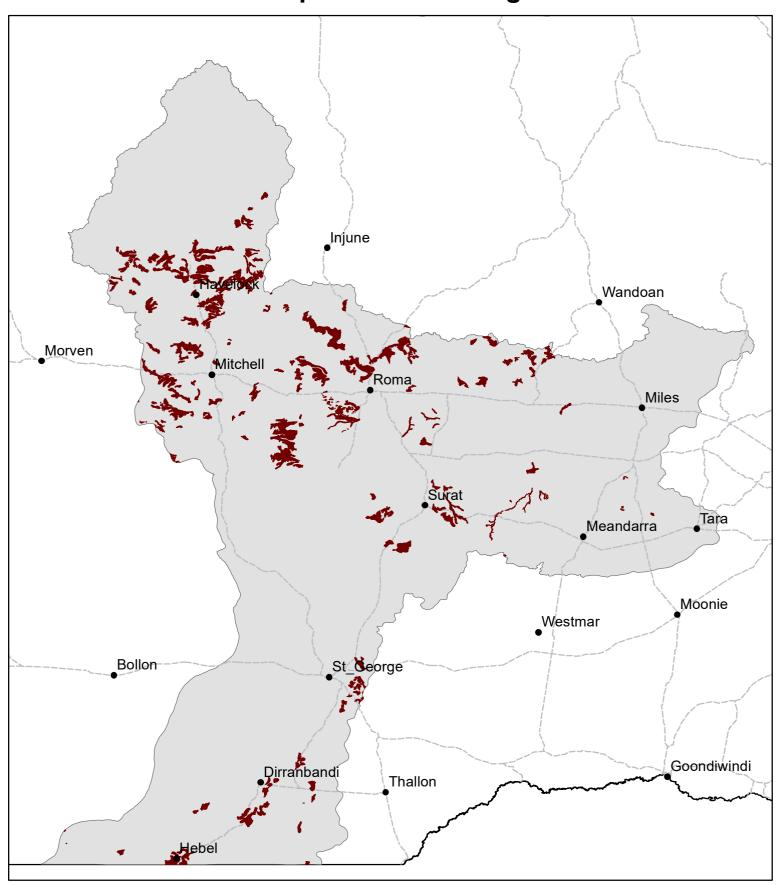
### **Regional Ecosystems**

6.4.3, 11.3.17, 11.9.10.

Land units; Map units; Land resource areas; Soil associations Land Units (Galloway *et al* 1974) 37, 39; Map Units (DPI 1984) 22; LRA, Soil Associations (DPI 1996) Poplar Box Rises, 8a; LRA (DPI 1987) 5 – Tartulla and 4 – Coogoon.



### **MB16** Poplar box with brigalow



Area of land type in region: 4%

Median rainfall (region): 400 – 615 mm Average rainfall (region): 438 – 630 mm

Area of land type with FPC: 28%

Median FPC: 22% Median TBA: 9 m2/ha



## Soft mulga



Landform

Flat to gently undulating plains.

**Woody vegetation** 

Mulga, false sandalwood, cypress pine, poplar box, beefwood and ironwood.

**Expected pasture** composition \* Denotes non-native "Expected Pasture Composition" species.

Preferred

Silky umbrella grass, cotton panic, mulga oats, kangaroo grass, mulga Mitchell grass, buffel grass\*.

Intermediate

Golden beard grass, silky heads, curly windmill grass, woollybutt, purple lovegrass, mountain wanderrie grass, bottlewasher grasses.

Non-preferred

Wiregrasses (e.g. Jericho, dark), five-minute grass, three-awn wanderrie grass, rough speargrass, greybeard grass.

Legumes

Slender tick trefoil, native indigo, Birdsville indigo.

Suitable sown pastures

Buffel grass, digit grass.

Introduced weeds

Soils

Shallow to moderately deep (50-120 cm) red sandy or loamy earths.

Description

Surface: Loamy hard or moderately hard surfaces; Surface texture: light sandy loam to clay loams; Subsoil texture: clay content increasing down profile to light to medium clays.

Water availability

Low to very low.

Rooting depth

Shallow

**Fertility** 

Low (phosphorus, carbon, nitrogen).

Salinity

Very low.



#### Non-sodic

рН

Usually acid throughout profile of red loams.

## Long-term carrying capacity information (A condition)

Based on fully watered area for 1AE = 450 kg animal consuming 8kg DM/day					
Median annual rainfall 469– 558 mm					
Pasture type Median tree cover Median annual pasture growth Safe annual utilisation pasture growth					
	(TBA m²/ha) (FPC %)	(DM kg/ha)	(%)	(ha/AE)	
Native species	0 TBA/FPC	1390 - 1500	15%	13 - 14	
	6 TBA 15 FPC	670 - 750	15%	26 – 29	

### **Enterprise**

### Breeding ewes and cows.

## Land use and management recommendations

- Mulga fodder provides drought protein reserves.
- Stock lightly during dry periods and post drought to maintain ground cover to minimise
  water and wind erosion, and to maximise rainfall capture.
- Use fire opportunistically as management tool to control woody weeds and dense mulga.

#### Land use limitations

- Fragile grazing lands.
- Wiregrasses often predominate in areas cleared of mulga and on sandier soils.
- Mulga density and/or woody weed invasion commonly limits pasture growth.
- Strip clearing is preferable to clearing of large areas to minimise erosion and degradation
- Soil nutrient deficiencies (phosphorus, sulphur, calcium, magnesium), acidity and poor surface structure.
- Dense stands of burrs (galvanised) and broad-leaved weeds (weir vine, pigweed, mulga fern, pimelea) may limit pasture growth, productivity and be toxic to stock.

## Conservation features and related management

- A high diversity of birds including babblers, thornbills, honeyeaters, pardalotes, parrots such as Mallee ringneck, blue bonnet and red-winged parrot can be found in the soft mulga woodlands.
- Mulga groves also provide habitat for the rare and threatened pink cockatoo, painted honeyeater, yakka skinks and the woma python.
- Native mammals found here include swamp wallaby, dunnarts and Forrest's mouse –
  particularly where good ground cover is maintained.
- Many areas have been extensively cleared or thinned, and significant areas are in poor condition due to irreversible sheet erosion.
- A grazing regime that allows spelling and control of feral animals (especially goats) can help to maintain cover in the ground layer and prevent erosion.
- Use of fire could assist in controlling woody weeds and enhance productivity and habitat potential of the land zone.

### **Regional Ecosystems**

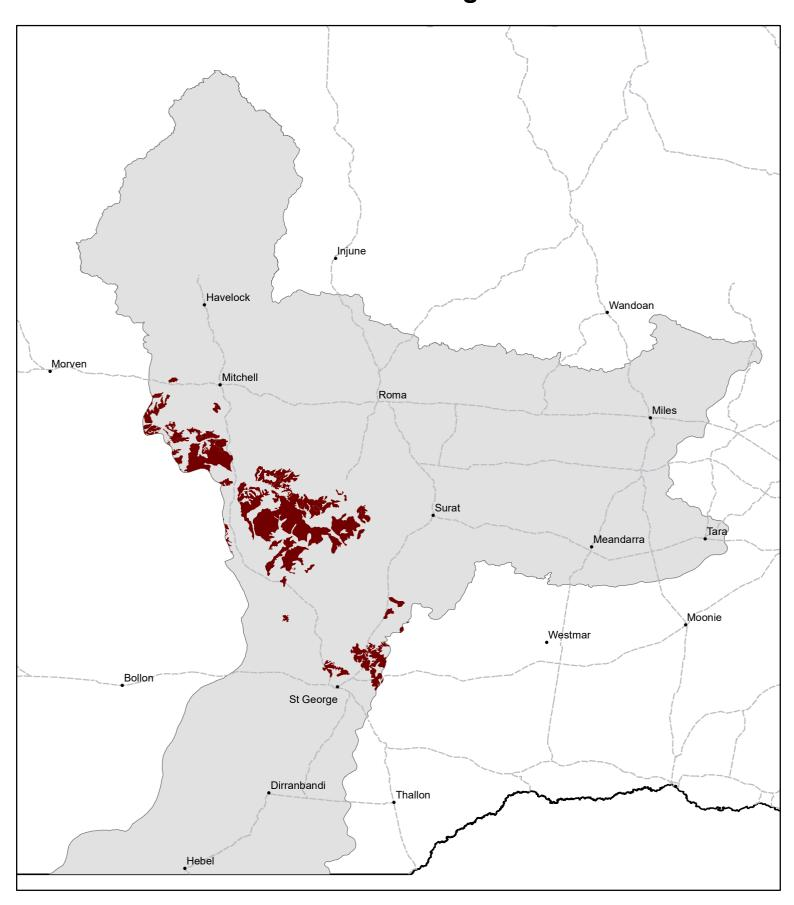
6.5.1.

Land units; Map units; Land resource areas; Soil associations

Land Units (Galloway et al 1974) 24; Map Units (DPI 1984) 3 (89), 43; LRA, (DPI 1987) Areas of soft mulga may occur in 4 – Coogoon, 10 - Macwood.



### MB17 Soft Mulga\*



Area of land type in region: 0.3% Median rainfall (region): 400 – 615 mm Average rainfall (region): 438 – 630 mm

Area of land type with FPC: 32%

Median FPC: 49% Median TBA: 21 m2/ha MB17 Soft Mulga is only present as a subdominat mapping unit.



## Softwood vine scrub on clay or loam



Landform

Ridges, slopes and sheltered gullies.

**Woody vegetation** 

Brigalow, belah, wilga, bottle trees, mountain coolibah, scrub trees, false sandalwood.

**Expected pasture** composition Uncleared sparse pasture.

\* Denotes non-native "Expected Pasture Composition" species.

Preferred

Queensland bluegrass.

Intermediate

Brigalow grass, buffel grass\*.

Non-preferred

Lovegrasses, dark wiregrass, rat's tail couch, slender chloris.

Legumes

Woolly glycine, glycine pea.

Suitable sown pastures

Bambatsi, purple pigeon grass, Angleton grass, creeping bluegrass, Rhodes grass, buffel grass, green panic, digit grass, tall finger grass, desmanthus, medic (barrel, burr), Caatinga stylo, leucaena. Short term (2 to 5 years) lucerne, burgundy bean, snail medic.

Introduced weeds

Parthenium, Bathurst burr, Noogoora burr.

Soils

Brown and grey brown clays (vertosols).

Description

Surface: Loose to weakly crusting; Surface texture: light to medium clay; Subsoil texture: medium clay.

Water availability

Moderate

Rooting depth

Between 30 to 90 cm.

Fertility

Low total nitrogen; moderate phosphorus.

Salinity

Very low.



Sodic to strongly sodic below 30 cm.

рН

Slightly alkaline.

# Long-term carrying capacity information (A condition)

Based on fully watered area for 1AE = 450 kg animal consuming 8kg DM/day						
Median annual ra	Median annual rainfall 546 – 561 mm					
Pasture type Median tree cover Median annual pasture growth Safe annual utilisation pasture growth						
	(TBA m²/ha) (FPC %)	(DM kg/ha)	(%)	(ha/AE)		
Native species	0 TBA/FPC	2840 - 2920	30% (sown)	3.3 - 3.4		
	21 TBA 49 FPC	< 770 - 790	30% (sown)	> 11– 12		
Buffel 3370 - 3650 35% 1.3 – 1.6						

### **Enterprise**

#### Finishing

# Land use and management recommendations

- Most areas of softwood scrub have been cleared and established to improved pastures.
- Retain trees on beds and banks of watercourses.
- Maintain vegetation belts for wildlife habitats and corridors.

#### Land use limitations

- Regrowth of some species.
- Surface sealing soils.
- Subsoil sodicity is common.
- Dense stands of burrs (galvanised) and broad-leaved plants (mintweed, pigweed) may limit pasture growth, productivity and be toxic to stock.

### Conservation features and related management

- Habitat for many rare and threatened plants including ooline, Bailey's cypress, Atalaya calcicola, Croton magneticus, Ehretia grahamii and Wrightia versicolor.
- Softwood scrubs provide important habitat for threatened species (e.g. common
  death adder, brigalow scaly-foot, short-necked worm-skink, greater long-eared bat);
  a large number of rare and endemic invertebrates (e.g. land snails and native dung
  beetles); and species that like to shelter in dense cover, such as black-breasted
  button-quail (now probably extinct from the region), barking owls, bandicoots and
  black-striped wallabies.
- Many animals particularly birds that live in rainforests or wet forests further east (e.g. emerald dove, wonga pigeon, scrubwrens, eastern yellow robin) can be found in these softwood scrubs.
- These habitats can be sensitive to fire and invasion by introduced pasture grasses such as buffel grass, which also provides fuel for damaging fires.
- In some cases, wallaby populations (where there are no predators such as dingos)
  can build up enough numbers to over-graze the ground layer of isolated remnant
  scrubs and vine thickets.

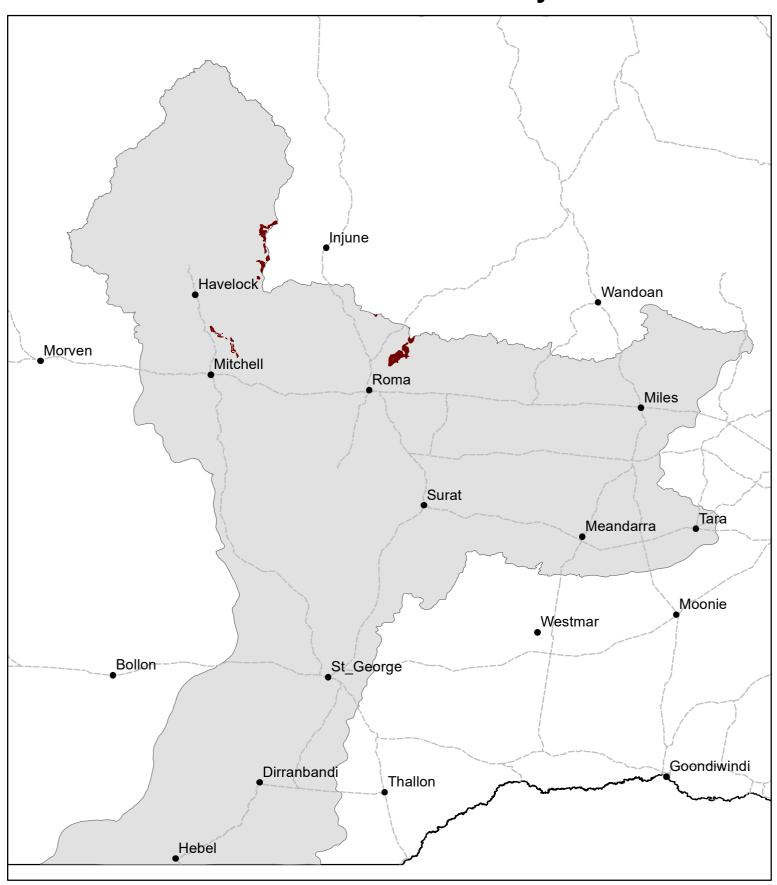
### **Regional Ecosystems**

11.8.3, 11.9.4a, 11.9.14.

Land units; Map units; Land resource areas; Soil associations Land Units (Galloway *et al* 1974) 9; Map Units (DPI 1984) 1; LRA, Soil Associations (DPI 1996) Brigalow Rises, 5c; Land Resource Areas (DPI 1987) 2 - Brigalow Uplands, Eumamurrin.



### MB18 Softwood vine scrub on clay or loam



Area of land type in region: 0.3% Median rainfall (region): 400 – 615 mm Average rainfall (region): 438 – 630 mm

Area of land type with FPC: 32%

Median FPC: 49% Median TBA: 21 m2/ha

